



UNIVERSITY OF MICHIGAN

Digitized by Google Original from





1.5

Z 999 .Q16

. .





Digitized by	Original from
UNIVERSITY OF MICHIGAN	UNIVERSITY OF MICHIGAN



No. 334.]

A CATALOGUE

Price 1s

PAGES

OF WORKS DEALING WITH

GEOGRAPHY, VOYAGES AND TRAVELS

CHIEFLY CONCERNING

AMERICA, AFRICA, AND AUSTRALASIA with some books on the NATURAL HISTORY AND LANGUAGES OF THOSE CONTINENTS

PART II.

CONTENTS


	AFRICA:	GENERAL WORKS			1.2	2.1		129-142	
		MACARTNEY MSS	Sec.					137-138	
		AFRICAN LANGUAG	ES					142-143	
e)	AUSTRAI	ASIA: GENERAL	WOR	KS			-	143-155	
	-	AUSTRALASIAN LA	NGUAG	ES	1	FRO	M	155	
		ADDENDA (COOK	MSS.	, ETC.				S 156	
		•					ATE		
				-	1		35	1	
		OFFERED AT THE	NET	PRICE	S AFF	XED.	BY		

BERNARD QUARITCH, 11 Grafton St., New Bond St.

LONDON, January, 1915

MEI PRICES APPIAED

Cablegrams: QUARITCH, LONDON. Inland Telegrams: QUARITCH, REG., LONDON. Telephone: REGENT, 473.



Recently issued: Catalogues No. 318, 322, 325, and 329, forming A CATALOGUE OF BOOKS IN ENGLISH LITERATURE AND HISTORY

350 pages, 4392 items.

A Supplement, now in the press, will be issued shortly

No. 332.]

A CATALOGUE

OF WORKS DEALING WITH

GEOGRAPHY, VOYAGES AND TRAVELS

CHIEFLY CONCERNING

AMERICA, AFRICA, AND AUSTRALIA

WITH SOME BOOKS ON THE

NATURAL HISTORY AND LANGUAGES OF THOSE CONTINENTS

PART I.

CONTENTS

AMERICA :	GENERAL	WORKS			5.7		•	45-52	
	CANADA					4		1 50 101	
	UNITED S	STATES	-				1.1	52-101	
	WEST IN	DIES .						101-104	
	MEXICO)	
	CENTRAL							104-124	
	SOUTH A	MERICA)	
	AMERICAN	N LANGUA	GES	4				124-127	
ARCTIC AN	D ANTA	RCTIC	REG	ION	S .			41-44	
ATLASES A	ND MAI	PS .					1	1-18	
GENERAL	WORKS							19-41	
HAKLUYT	SOCIETY	τ.						29-32	
ADDENDA								127-8	
Digitize	ed by			~		Origina			
UNIVERSITY C	F MICHIGA	N.		UI	VIVER	SITY (DF MI	CHIGAN	

V. AFRICA

1017 [ALCAFORADO (François)]. Relation Historique De La Découverte De L'Isle De Madere. Traduit du Portugais. A Paris, Chez Claude 1671 0 10 0 Barbin . . . M.DC.LXXI . . . Sm. Svo., calf

1018 ALGERIA. Exploration Scientifique de l'Algérie pendant les Années 1840, 1841, 1842, publiée par Ordre du Gouvernement et avec le Concours d'une Commission académique. Botanique. 2 vols. (text), 1 vol. (atlas), folio, with 90 coloured plates (1-22, 22 bis, 23-45, 45 bis, 46-56, 58-69, 71-90); half brown morocco neat 1846-50 12 12 0

CONTENTS

CRYPTOGAMIE par Durieu de Maisonneuve. Avec le Concours de Montagne, Bory de Saint-Vincent, L.-R. Tulasne, C. Tulasne, Léveillé. PHANÉROGAMIE (Groupe des Glumacées) par E. Cosson et Durieu de Maisonneuve. No plates 57 and 70 ever appeared.

ALMEIDA (Manoel d')-see TELLEZ.

1019 ALVAREZ (Fr.). Historia de las cosas de Ethiopia, en la qual se cuenta muy copiosamente, el estado y potēcia del emperador della . . . con otras infinitas particularidades . . . segun que de todo ello fue testigo de vista Frácisco Aluarez ... (Colophon) ... Fue impressa la presente historia de Ethiopia, en la . . . Ciudad de Caragoça, en casa de Agostin Millan . . . Acabose a doze dias del mes de Deziembre. Año de mil quinientos sessenta y uno.

> Sm. folio, a stamp on title; a fine copy in contemporary limp vellum Zaragoza, 1561

8.

This was the first book devoted to Abyssinia, and by virtue of its intrinsic importance, it still ranks foremost in the literature of the subject.

Leaves 72-86 contain what is THE SECOND COLLECTIVE EDITION OF JESUIT RELATIONS. There are eight letters in it; the first from Melchior Nuñez, 1554, informs Ignatius Loyola of the death of Francis Xavier; the second from Goa, 1554, treats of Japan; in the third Melchior Nuñez writes from Malacca, 1554; the fifth is from Pinto from Malacca 5 December 1554 [he is simply miscalled Hernādez]: the sixth Information from Malacca about China, from one who had been for six years prisoner there; the seventh is from Hermano Joseph in Brazil; and the eighth also from Brazil written by Juan de Azpilcueta in Puerto Seguro in 1555.

1020 -Historia De Las Cosas De Ethiopia . . . segun que de todo ello fue testigo de vista Francisco Aluarez . . . traduzida por Miguel de Selues . . . En Toledo . En casa de Pedro Rodriguez . . . Año de 1588. Acosta de Blas Perez. . . 12mo., slightly wormed; old calf gilt

0 0 3 Toledo, 1588

12

0

0

Notwithstanding the change in the name of the translator, this version is the same as that in the Antwerp edition of 1557.

Portugese Embassy to Abyssinia.—see HAKLUYT SOCIETY. I, 64.

1021 ANDERSSON (C. J.). Lake Ngami; or, Explorations and discoveries during four years' wanderings in the wilds of South Western Africa. 1856 Roy. 8vo., with map and 14 plates; cloth

1022 ANGAS (George French). The Kafirs Illustrated in a Series of Drawings taken among the Amazulu, Amaponda, and Amakosa Tribes, also portraits of . . . other races inhabiting Southern Africa. Impl. folio, with portrait, 30 MAGNIFICENT COLOURED PLATES, and 11 woodcuts; a fine copy, half bound; SCARCE 1849

1849 1023 — another copy. Impl. folio, half green morocco AZURA (G. E. de). Discovery and Conquest of Guinea. 2 vols.—see HAKLUYT SOCIETY. I, 95 and 100.

1024 BAINES (Thomas). Gold Regions of South Eastern Africa . . . accompanied by Biographical Sketch of the Author. 8vo., with portrait, large folding map in pocket, 4 plates, and a facsimile of a letter from 1877 Dr. Transtone to Mr. Baines: cloth

0 16 0

18 18 Ū

20 0 0

0 12 6

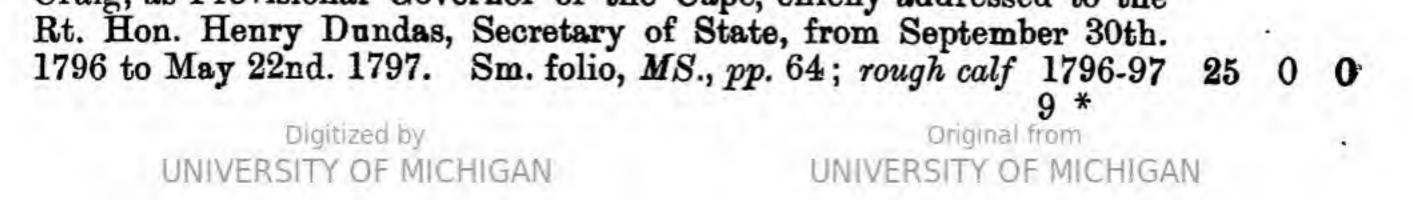
9
Original from
UNIVERSITY OF MICHIGAN

		C		3	
1025	BAKER (Sir Samuel W.). The Albert N'Yanza Great Basin of the Nile,	£	8.	d.	
	and Explorations of the Nile Sources. 2 vols., 8vo., with maps, illus- trations and portraits; cloth, 7s 6d, or half morocco 1866	0	10	0	
1026	another edition. 2 vols., post 8vo., with maps, illustrations, and portraits; cloth 1867	0	6	0	
1027	——————————————————————————————————————	0	2	0	
1028			12	6	
1029	BARROW (John). An Account of Travels into the Interior of Southern Africa 1797-98. 2 vols., 4to., with maps and plate; a fine copy in	Ū		Ū	
	calf 1801-4	1	8	0	
1030		1	10	0	
	the same. Second edition. 2 vols., 4to., with maps and 9	•	E	0	
1032	COLOURED plates by S. Daniel; russia gilt. BARTH (Henry). Travels and Discoveries in North and Central Africa, being a Journal of an Expedition in 1849-55. 5 vols., 8vo., with numerous maps and coloured plates; cloth, or half calf 1857-58	22	5 2		
1033	The field of Dr. Barth's explorations extended from Tripoli to Adamawa and from the Senegal to Darfur. He holds high rank among African travellers, and was one of the few who have been able to describe Timbuktu with exact knowledge. BEAVER (Philip). African Memoranda: relative to an Attempt to es-				
	tablish a British Settlement in the Island of Bulama on the Western coast of Africa, 1792. 4to., with map; bds., uncut 1805	0	5	0	
1034	BENIN. Antiquities from the City of Benin and from other parts of West Africa. Folio, with 32 collotype plates; half cloth, £1. 5s or half morocco British Museum, 1899	1	14	0	
1035	Antique Works of Art from Benin, collected by LieutGen. PITT RIVERS. 4to., with 50 plates figuring 393 objects of art in brass,				
1036	 bronze, and ivory; sewed, 15s, or, cloth The works of art described in this volume were obtained by the punitive expedition in 1897. BETHENCOURT (J. de). The Canarian.—see HAKLUYT SOCIETY. I, 46. BLANFORD (W. T.). Observations on the Zoology and Geology of 	0	18	0	
1007	Abyssinia, made during the Progress of the British Expedition to that Country in 1867-68. 8vo., with folding plate, geological view, and 8 coloured plates of Birds by Keulemans; cloth 1870	0	14	0	
1037	BLEEK (W. H. I.). Reynard the Fox in South Africa; or, Hottentot Fables and Tales. 8vo., cloth Chiefly translated from original Manuscripts in the Library of His Excellency Sir George Grey, K.C.B.	0	5	0	
1038	——————————————————————————————————————	1	1	0	
1039	BOWDITCH (T. E.). Mission from Cape Coast Castle to Ashantee. 4to., with a map and coloured plates; with manuscript notes by W. Beckford; calf extra, gilt edges, by C. Lewis 1819	5	0	0	
1040		0	12	6	
1041	BROOKS (H.). Natal; a History and Description of the Colony: in- cluding its Natural Features, Productions, Industrial Condition and Prospects. Edited by Dr. R. J. Mann. 8vo., with 2 maps, and 14 plates, 6 of which are COLOURED; calf gilt 1876		15		
1042	BRYDEN. The Great and Small Game of Africa. A Full Account of their Distribution, Habits, and Natural History, with Experiences of their Pursuit in the Field. Written by a Number of Sportsmen, under the Editorship of H. A. Bryden. 4to., with numerous illus- trations in the text, and 15 coloured plates; cloth, £2. 10s; or, half				
	morocco 1899	2	16	0	

Digitized by	Original from
UNIVERSITY OF MICHIGAN	UNIVERSITY OF MICHIGAN

	. 1010		£	s.	d.
	~ 1043	BURROWS (Guy). The Curse of Central Africa. With which is in- corporated a Campaign amongst Cannibals. By Edgar Canisius. 8vo., with map and a large number of illustrations; cloth 1903	0) 7	6
+	1044	[BURTON (Sir R. F.)]. Wanderings in West Africa from Liverpool to Fernando Po. 2 vols., post 8vo., with map and plate; cloth 1863	0	12	6
	1045	지 같이 지 않는 것 같은 것 같			
	1 4 A A	—— First Footsteps in East Africa. 2 vols., 8vo., cloth 1894	U) 6	U
	1040	——————————————————————————————————————	C) 7	6
		Source of the Nile.			
	1047	BURY (G. Wyman). Uz. The Land of Uz. By Abdullah Mansûr (G. Wyman Bury). 8vo., with folding map and 25 plates; cloth 1911 This work, dealing with a region of Southern Arabia, "the Land of Uz," little known to Europeans, is divided into two parts. Part I is a description of the Aden Protectorate. Part II is an account of certain districts beyond the limits of the Aden Protectorate, which have not hitherto been visited by other Europeans.	C	8	6
	1048	BUXTON (E. N.). Two African Trips, with notes and suggestions on Big Game Preservation in Africa. 8vo., with a large folding map (loose in pocket), and 80 plates; cloth 1902	0	10	0
	1049	Presentation copy with the author's inscription. CAMERON (V. Lovett). Across Africa. 2 vols., 8vo., with maps and illustrations; cloth 1877	C	10	0
	1050	CAMPBELL (John). Travels in South Africa, being a Narrative of a Second Journey in the Interior of that country. 2 vols., 8vo., with map and 12 coloured plates; boards, uncut 1822		12	
	1051	CAPE TOWN. Waarheid en onpartydigheid, of De Meditator in het klein. Eene Komplete verzameling der Inleidings-artikels van het nieuwsblad de "Meditator" van deszelfs begin in July 1837, tot het einde van February dezes jaars. Eerste band, bevattende de 35 eerste nommers. 8vo., cloth Cape Town, 1838	2		0
		CASTANHOSA and BERMUDEZ. Embassy to Abyssinia.—see HAKLUYT Society. II, 10.			
	1052	CHAPMAN (Abel). On Safari: Big-Game Hunting in British East Africa, with Studies in Bird-Life. 8vo., with numerous plates and other illustrations; cloth (pub. 16s net) 1908	0	10	0
	1053	COCHELET (C.). Narrative of the Shipwreck of the Sophia on the 30th of May, 1819, on the Western Coast of Africa, and of the captivity of a part of the crew in the desert of Sahara. 8vo., with a map and plates;			~
	1054	half calf [1822 CONTAND (Semmel) A History of the Island of Medamanne One with	0	6	0
	1094	COPLAND (Samuel). A History of the Island of Madagascar. 8vo., with map; calf neat 1822	0	6	0
	1055	CORY (G. E.). The Rise of South Africa. A History of the Origin of South African Colonisation and of its Development towards the East			
		from the Earliest Times to 1857. Vol. I.—From the Earliest Times to the Year 1820. 8vo., with 44 plates and 3 maps; cloth 1910	0	15	0
	1056		0	18	0
	•	To be completed in four volumes. Though this work deals largely with the History of the Eastern Province of the Colony of the Cape of Good Hope, it is essentially an account of all the chief matters which have made South African history. In the Eastern Province have happened all the Kaffir wars, the undue missionary interference in political matters, the causes of the racial feeling between British and Dutch—Slagter's Nek—the great trek which led ultimately to the establishment of Natal and the Transvaal, and therefore, indirectly, to the troubles of later times, which culminated in the late Anglo- Boer War.			

1057 CRAIG (Sir James). Original Entry Book of Letters of Sir James Craig, as Provisional Governor of the Cape, chiefly addressed to the Rt. Hon. Henry Dundas, Secretary of State, from September 30th.



CRAIG (Sir James), continued :

r'

1058 —— Proclamations of Sir James Craig. Copies of all Proclamations and public papers issued and published at the Cape of Good Hope during the Government of Sir James Craig. Folio., MS., pp. 106; 1795-97 calf

The first proclamation is one issued two days after the surrender of the Colony to the British Force, which took place on September 16th., 1795. The first few were signed by all three commanders at the Cape, viz: General Alured Clarke, Rear-Admiral Keith Elphinstone, and Major-General Craig, (the latter was not knighted until 1797).

These proclamations are of great interest since they show the means adopted after the capture of Cape Town, and the overthrowal of the Dutch Government, to bring the remainder of the country under British rule.

Craig, who had served with distinction in North America and the Netherlands, had, in conjunction with Major-General Alured Clarke, effected the capture of the colony of the Cape of Good Hope from the Dutch in 1795. He remained there as governor until 1797 when Lord Macartney relieved him. For his services he was invested with the Order of the Bath.

1059 CRANWORTH (Lord). A Colony in the Making; or, Sport and Profit in British East Africa. Svo., with map and 38 plates; cloth 1912

1060 DANIELL (Samuel). African Scenery and Animals [being Illustrations of the Animals and Native Inhabitants in Southern Africa]. 2 parts in 1 vol., roy. folio, ORIGINAL EDITION, 30 plates COLOURED LIKE DRAWINGS, with descriptive text; newly bound in half red morocco; VERY SCARCE

d.

0

63

0

0 12 0

- 1061 -- the same. 2 parts in 1 vol., oblong impl. folio, bound in contemporary red morocco, richly gilt 52 10 0 (1804-5)
- 1062 ——— Sketches representing the Native Tribes, Animals, and Scenery of Southern Africa, from Drawings made by the late Samuel Daniell, engraved by William Daniell Oblong am folio 48 plates with

	descriptive text; bds., SCARCE . 1820	4	4	0	
1063	the same. Oblong folio, LARGE PAPER, with proof impressions of the 48 plates, on India Paper; half morocco 1820	5	0	0	
1064	DAPPER (O.). Description De L'Afrique Traduite du Flamand D'O. Dapper A Amsterdam, Chez Wolfgang, Waesberge, Boom & van Someren, M.DC.LXXXVI. Folio, titles engraved and letterpress, with maps and numerous fine plates of Views, monuments, natural history, costumes, etc.; old calf Amsterdam, 1686	2	2	0	
1065	DARTER (A.). The Pioneers of Mashonaland (Men who made Rhodesia). 8vo., with map; cloth 1914	0	5	0	
1066	DECKEN (C. C. von der). Reisen in Ost-Afrika in den Jahren 1859-65. Vogel. Bearbeitet von J. Cabanis. (With 18 coloured plates)—Saugethiere und Amphibien. Bearbeitet von W. C. H. Peters. (With 6 coloured plates)—in 1 vol., impl. 8vo., half calf neat; presentation copy from the author to P. L. Sclater				
1067	Leipzig and Heidelberg, 1869 DENNETT (R. E.). At the Back of the Black Man's Mind: or Notes on the Kingly Office in West Africa. 8vo., with 21 illustrations; cloth (pub. 10s net) 1906		10 4		
1068	DICKINSON (Capt. F. A.). Big Game Shooting on the Equator [East Africa]. With an introduction by Sir Charles N. Eliot. Svo., with 77 illustrations from photographs; cloth (worn) 1908	0	6		
1069	DONKIN (Sir Rufane). A Dissertation on the Course and probable Termination of the Niger. 8vo., with folding and other maps; hf. bd. 1829	0	3	0	
	Bound up with this is "A Letter to the publisher of 'A Dissertation,'" by its author.				
1070	DRUMMOND (Hon. W. H.). The Large Game, and Natural History of South and S.E. Africa. 8vo., with map, 13 plates, and 20 woodcuts; cloth Edinburgh, 1875	0	12	6	



⁵⁰ (1804-5)0 0

£ 107I [DUBOIS]. The Voyages made by the Sieur D. B. to the islands Dauphine or Madagascar & Bourbon or Mascarenne in 1669-72. Translated and edited by P. Oliver. 8vo., with folding map and 34 illustrations; cloth 1897 0 This volume forms a supplement to the Voyage of François Leguat, issued by the Hakluyt Society. 1072 DUNTON (John). A True Iournall Of The Sally Fleet, VVith The Proceedings Of The Voyage. Published by Iohn Dunton, London Mariner, Master of the Admirall call'd the Leopard. Whereunto is annexed a List of Sally Captives names . . . London, Printed by Iohn Dawson for Thomas Nicholes . . . 1637. Sm. 4to., with the curious large folding map; a very fine copy in blue levant morocco by De Sauty, gilt top, the other edges ENTIRELY 1637 7 UNCUT Uncut copies must be of extreme scarcity. The map, which was drawn by Richard Simson and engraved by Ralph Hall, is found in very few copies of the work. 1073 DURAN (Antonio). Cercos De Mocambique Defendidos Por Don Estevan De Atayde . . . Escritos Por Antonio Duran . . . En

Madrid, Por la viuda de Alonso Martin. Año 1633. Sm. 4to., a short copy having some leaves mended, and a few words of the title and introductory pages made up in facsimile; vellum Madrid, 1633

A very rare book by an old soldier, recording two investments, in 1607 and 1608, in which the Portuguese governor at Mozambique foiled the attempts of a large Dutch fleet.

1074 ELLIS (William). History of Madagascar. 2 vols., 8vo., with map and 19 plates including one printed in oil colours by G. Baxter; cloth [1838] 1075 ——— Three Visits to Madagascar during the years 1853-56. 8vo.,

0 0

5

3

9

2

1

0

0

21

0

0

0

0

7 6

6

s. d.

7

10

7

0

- with map and plates; cloth 1858
- 1076 EMIN PASHA. Emin Pasha in Central Africa, being a Collection of his Letters and Journals. 8vo., with 2 portraits and a folding map; cloth 1888

ESPINOZA (Alonso de). The Guanches of Tenerife.—see HAKLUYT SOCIETY. 11, 21.

- 1077 ESTACIO DO AMARAL (Melchior). Tratado Das Batalhas, E Sucessos Do Galeão Sanctiago com os Olandeses na Ilha de Sancta Elena. E da Náo Chagas com os Vngleses antre as Ilhas dos Açores : Ambas Capitainas da carreira da India. E da causa, & desastres, porque em vinte annos se perderão trinta & oito náos della : com outras cousas curiosas. . . Sm. 4to., with a large folding bird's-eye map of St. Helena and 5 woodcuts; A FINE COPY in red levant morocco extra, gilt edges, by Bedford Lisbon, 1604
- 1078 FAULKNER (H.). Elephant Haunts : being a Sportsman's Narrative of the Search for Dr. Livingstone. 8vo., with frontispiece; cloth 1868
- 1079 FILIPPI (Filippo de). Il Ruwenzori. Viaggio di Esplorazione e prime ascensioni. Roy. 8vo., with 5 maps, 32 plates, and many other illustrations; buckram 1908
- 1080 Ruwenzori. An Account of the Expedition of H.R.H. The Duke of the Abruzzi. With a Preface by H.R.H. The Duke of the Abruzzi. Roy. 8vo., with 5 maps, 32 plates, and many other illustrations; buckram (pub. £1. 11's 6d) 1908

The English translation of the preceding item.

1081 FLACOURT (E. de). Histoire De La Grande Isle Madagascar. Composée Par le Sieur De Flacourt, Directeur general de la Compagnie Françoise de l'Orient, et Commandant pour sa Majesté dans ladite Isle, et Isles adjacentes. A Paris, Chez Alexandre Lesselin . . . M.DO.LVIII. . . 4to., with many maps and plates; half calf Paris, 1658 1082 FREJUS (Ronald). The Relation of a Voyage Made Into Mauritania, in

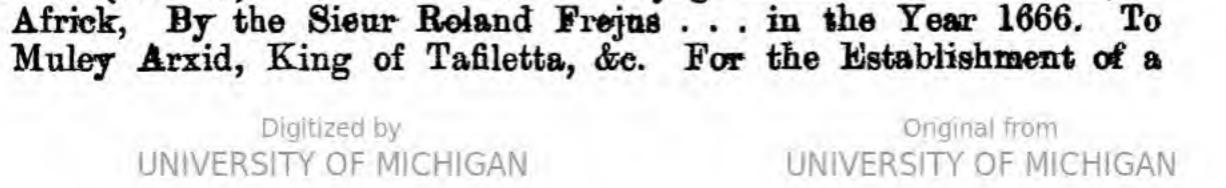
2 10 0

0

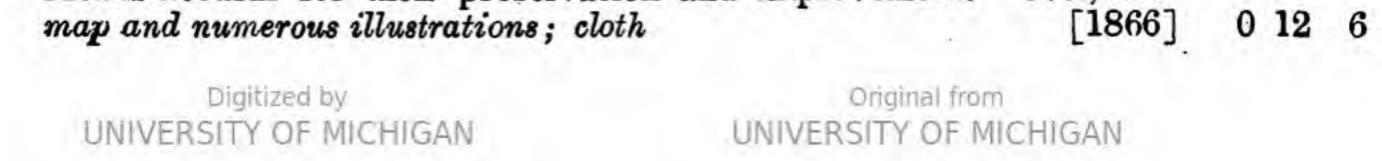
6

0

0 12 6



FREJ	us (Roland), continued :— Commerce in all the Kingdom of Fez Englished out of French. London, Printed by W. Godbid, and are to be sold by Moses Pitt	£	8.	d.	3
	1671. Sm. 8vo., old sheep Bound up in the same volume is: "A Letter, in answer to divers Curious Questions Concerning the Religion, Manners, and Customs, of the Countrys Of Muley Arxid Also Their Trading to Tombotum for Gold By Mons. A.**** who lived 25 years in Morocco. Englished out of French. London, Printed by B. G. and are to be sold by Moses Pitt 1671."	1	5	0	
	GIBSON (J. Y.). The Story of the Zulus. New edition, revised and extended. 8vo., with genealogical table and 11 plates; cloth 1911	0	7	6	
1084	GLAS (George). The History of the Discovery and Conquest of the Canary Islands. 4to., with a map and 2 plans; half calf 1764	0	10	0	
1085	the same. 4to., russia gilt 1764	0	15	0	5
1086	 GOLDEN COAST. The Golden Coast, Or A Description Of Guinney. 1 In it's Air and Situation. 2 In the Commodities imported and exported 3 In their way of Traffick, their Laws and Customes. 4 In it's People, Religion, War and Peace, 5 In it's Forts and Havens. 6 In four Rich Voyages to that Coast London, Printed for S. Speed 1665. 				
	Sm. 4to., a large copy in calf Highly interesting, although lacking the initiation (but not the results) of dis- covery. The author describes the voyage of two ships from Portsmouth in 1553, and afterwards speaks of four other voyages to which he only gives a time by months, and not by years.	5	15	0	
1087	GORDON-CUMMING (R.). Five Years of a Hunter's Life in the far Interior of South Africa. Second edition. 2 vols., post 8vo., with numerous illustrations; cloth 1850	0	16	0	
1088	GRANT (J. A.). A Walk across Africa. 8vo., with a large folding map; cloth 1864	0			
1089	HAHN (T.). Tsuni-Goam the Supreme Being of the Khoi-Khoi [Hot- tentots]. 8vo., cloth 1881	0		0	
1090	HAMILTON (James). Wanderings in North Africa. Post 8vo., with map and 8 plates; cloth 1856	Č			
1091	HARCOURT (E. Vernon). Sporting in Algeria. 12mo., with frontispiece and folding map; cloth (1859)		5		
1092	HARRIS (W. Cornwallis). Narrative of an Expedition into Southern Africa, 1836-37, from the Cape of Good Hope, through the territories of the chief Moselekatse. Svo., with map, and 4 lithographic plates done in Bombay; hf. bd. He visited not only the Matabele King, but also saw the emigrant Boers of the Transvaal in their first camp.				
1093	——— Portraits of the Game and Wild Animals of Southern Africa. Impl. folio, frontispiece, 30 coloured plates, and numerous vignettes;	10	10	0	
1094	half morocco; SCARCE ————————————————————————————————————	21	16 0		
1095	Both these copies are of the original issue, with the vignettes. —— Wild Sports of Southern Africa. Roy. 8vo., with map and 26			1	
1096	coloured plates; cloth HENRY (Prince), the Navigator. Major (R. H.). Vida do Infante D. Henrique de Portugal e seus resultados. 8vo., with maps and plates; sewed Lisbon, 1876		16		
1097	HEUGLIN (M. Th. von). Reise nach Abessinien, den Gala-Ländern, Ost- Sudán und Chartúm in den Jahren 1861 und 1862. 8vo., with map				
1098	and 10 plates (some coloured); hf. bd. Jena, 1868 HOBLEY (C. W.). Ethnology of A-Kamba and other East African Tribes.		4		
1099	 Svo., with map and 27 plates; cloth HOLDEN (W. C.). The Past and Future of the Kaffir Races, in three parts. I. Their History. II. Their Manners and Customs. III. The Means needful for their preservation and improvement. 8vo., with 	0	4	0	



1100		£	8.	d.
1100	HORSBRUGH (Major Boyd). The Game-Birds and Waterfowl of South Africa. Roy. 8vo., with 67 COLOURED PLATES by C. G. Davies; in			
	four parts as issued 1912	4	4	0
	This important work is now completed. It can also be supplied in half morocco at £4. 14s.	T	-	0
1101	JACKSON (J. G.). An Account of the Empire of Marocco to which is added an accurate and interesting Account of Timbuctoo. 4to.,	*		
	with 2 maps and 11 plates (some coloured); calf, rubbed 1809	0	15	0
1102	JEPPE's Map of the Transvaal and surrounding territories. 6 large linen			1
	sheets, folded to 8vo. size, in a cardboard case (?1895)	0	5	0
1103	[JERONYMO (Father)]. A short Relation Of the River Nile		0	v
	And of other Curiosities: Written by an Eye-witnesse, who lived			
	many years in the chief Kingdoms of the Abyssine Empire. London,	• •		
	Printed for John Martyn, Printer to the Royal Society 1669.	2.2		
	Sm. 8vo., newly bound in calf gilt, gilt edges 1669	1	15	0
	This was translated from a Portuguese manuscript at the desire of the Royal	-	10	U
	Society by Sir Peter Wyche.			
1104	JOBSON (Richard). The Golden Trade: Or, A discouery of the River			2
	Gambra, and the Golden Trade of the Aethiopians. Also, The Com-			
	merce with a great blacke Merchant, called Buckor Sano, and his report of the houses couered with Gold, and other strange observations			
	for the good of our owne countrey; Set downe as they were collected in			
	trauelling, part of the yeeres, 1620. and 1621. By Richard Iobson,			
	Gentleman . London, Printed by Nicholas Okes 1623.			
	Sm. 4to., a fine copy in black morocco (an English binding of about			
	1660), gilt edges 1623	10	10	0
	Takan miled from Destroyeth in 1000 in a ship cost by the Calant			-

Jobson sailed from Dartmouth in 1620, in a ship sent out by the Guinea Adventurers. He spent some time among the Mandingoes, and his narrative is one

of curious interest.	When he returned to	England he seems	to have passed	into the
service of the Virgin	ia Company.			

The Huth copy realized £14. 10s.

1105 JOHNSTON (Sir H. H.). The River Congo, from its mouth to Bólóbó; with a General Description of the Natural History and Anthropology of its Western Basin. Svo., with 2 maps and 68 illustrations; cloth 1884 1106 KAFFIR WAR. A Narrative of the Irruption of the Kafir Hordes into

the Eastern Province of the Cape of Good Hope, 1834-35. Compiled from Official Documents and other authentic sources by the Editor of the "Graham's Town Journal." 8vo., with map; half calf; scarce

135

0 7 6

3 0

6

3

0 12

0

3

0 12 0

0 10 6

0 10 6

0

0

8 6

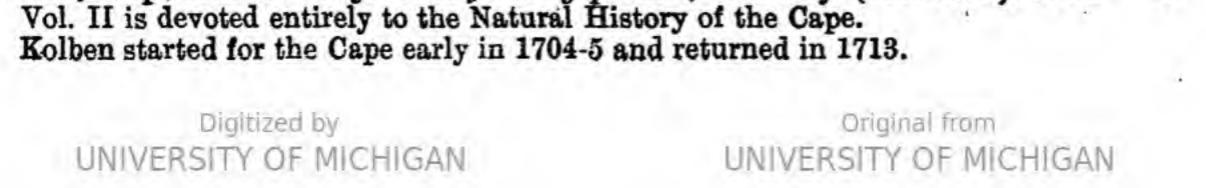
With bookplate of Right Hon. Sir Robert Peel.

1107 KAY (Stephen). Travels and Researches in Caffraria: describing the Character, Customs, and Moral Conditions of the Tribes inhabiting that portion of Southern Africa. . . Post 8vo., with map and plates; half morocco neat 1833

1108 KEATINGE (Col. Maurice). Travels through France and Spain to Morocco. Comprising a narrative of the Author's residence in that Empire. 2 vols. in 1, roy. 4to., with 34 plates; bds., uncut 1817


- 1109 KELTIE (J. Scott). The Partition of Africa. 8vo., with 21 maps; 1893 cloth
- 1110 KERR (Dr. Robert). Morocco after twenty-five Years : a Description of the Country, its Laws and Customs, and the European Situation. 8vo., 1912with 2 maps and 46 plates; cloth
- 1111 KIRBY (F. V.). In Haunts of Wild Game. A Hunter-Naturalist's Wanderings from Kahlamba to Libombo. 8vo., with portrait, map, and numerous illustrations by C. Whymper; cloth (pub. £1. 5s) 1896

1112 KOLBEN (Peter). The Present State of the Cape of Good-Hope: Or A Particular Account of the several Nations of the Hottentots . . . Together with A Short Account of the Dutch Settlement At the Cape ... Done into English ... by Mr. Medley. 2 vols., 8vo., with portrait, map, and 27 single and folding plates; old calf (rebacked) 1731



Graham's Town, 1836

		£	8.	d.	
1113	LANDER (R.). Records of Captain Clapperton's Last Expedition to Africa. 2 vols., post 8vo., with portrait; boards, uncut 1830	0	6	0	
1114	LATROBE (C. I.). Journal of a Visit to South Africa in 1815 and 1816, with some Account of the Missionary Settlements. 4to., with map and 16 plates, 12 of which are coloured; calf neat 1818	1	10	0	
1115	LAUGIER DE TASSY. Histoire du Royaume d'Alger, avec l'Etat présent de son Gouvernement, de ses Forces 12mo., with map and 1 plate; calf gilt Amsterdam, 1725	0	5	0	
1116	LE MAIRE (Le Sieur). Les Voyages Du Sieur Le Maire Aux Iles Canaries, Cap-Verd, Senegal, Et Gambie sous Monsieur Dancourt Suivant la Copie A Paris, Chez Jaques Collombat M.DC.XCV 12mo., with a plan of the port and harbour of Brest and 5 plates; calf	0	18	0	1
	LEO AFRICANUS. History and Description of Africa. 3 vols.—see HAKLUYT SOCIETY. I, 92-94.				
1117	LE VAILLANT (F.). Voyage dans l'Intérieur de l'Afrique par le Cap de Bonne-Espérance, dans les années 1780-85. 2 vols., 1790. —Second Voyage dans l'Afrique. 3 vols. (1794)—together 5 vols., 8vo., with maps and plates ; calf neat Paris, 1790-(4)	1	10	0	
1118	Second Voyage dans l'intérieur de l'Afrique 1783-5. 3 vols., 8vo., with 22 plates; half bound (1794)	0	12	6	
1119		1		0	
1120	——— New Travels into the interior parts of Africa, by the way of the Cape of Good Hope, 1783-5. Translated from the French. 3 vols., 8vo., with 22 plates (map missing); bds., uncut 1796		16		
1121	——————————————————————————————————————	1	15	0	
1122	LIVINGSTONE (David). Missionary Travels and Researches in South Africa. 8vo., with portrait, 2 maps, and 44 plates; cloth 1857	0	5	0	
1123	LUCAS (Capt. Thomas). Pen and Pencil Reminiscences of a Campaign in South Africa. 4to., illustrated with 21 beautiful COLOURED plates; cloth 1861	3	3	0	
1124	RARE, especially with the plates coloured. LUDOLPH Historia Æthiopica, Sive Brevis & succincta descriptio Regni Habessinorum Francofurti ad Mœnum Prostat apud Joh. David Zunner clolocLXXXI. Folio, with plates; vellum				
1125	Frankfort, 1681 —— A New History of Ethiopia. Being A Full and Accurate Description Of The Kingdom of Abessinia By Job Ludolphus Made English, by J. P. Gent. London, Printed for Samuel Smith 1682. Folio, with 8 plates (lacking 1 plate and the Genealogic Table); old calf 1682		10 10		
1126	LUGARD (Lady). A Tropical Dependency. An Outline of the Ancient History of the Western Soudan, with an Account of the Modern Settlement of Northern Nigeria. Roy. 8vo., with 2 folding maps; buckram) 10		
1127	LYELL (D. D.). Nyasaland for the Hunter and Settler. By D. D. Lyell. 8vo., with map and 23 plates; cloth 1912) 5	0	
1128	LYNE (R. N.). Zanzibar in contemporary times. 8vo., with maps and plates; cloth 1905) 3	6	
1129	LYON (G. F.), A Narrative of Travels in Northern Africa in the Years 1818 to 1820. 4to., with folding map and 17 coloured plates; half calf				



MACARTNEY MSS.:

Lord Macartney, the son of a country gentleman of Lissanoure in the north of Ireland, without any family connections to help him in his career in the diplomatic world, rose to the highest offices by the brilliancy of his talents.

In 1796 he was appointed Governor and Captain-General of the Cape while recruiting his health in Italy. Mr. Dundas, the Secretary of State for the Colonies, realized the necessity for a strong man at the helm of the newly acquired colony. Owing to the state of his health, Macartney did not desire the office in question, and it was only at the earnest desire of King George III that he accepted it, on the condition that, should he be too ill to remain at the Cape, he could hand over his office to the next in command and return home, without waiting for the appointment of a successor. Except for the salaries of officials, over which he had no control, his administration at the Cape was economical and just, and this, combined with the sense of security which his presence gave, rapidly brought comparative prosperity to the new colony. He was a great believer in the possibility of the eventual amalgamation of the English and Dutch. He was of the opinion that the Colony should be administered by the East India Company and not by the Government. He thought that South Africa would be one of the best places in which to grow cotton, and in one of his letters he speaks of some which had been shown to an expert from India, who stated that it was the best he had ever seen.

Apparently nearly all the following items are in the handwriting of Acheson Maxwell, one of the private secretaries.

1130 ACCOUNT OF THE CAPE OF GOOD HOPE in 1798. Folio,

£ s. d.

MS., pp. 201; boards

The volume contains a General Description of the Colony as divided into the Districts of Cape Town, Stellenbosch and Drakenstein, Swellendam and Graaff Reynnett; an account of the Revenues and improvement thereof, of the Lombard or Loan Bank, of the State of the Church and its revenues, of the Court of Justice, of the Commissary Court and Court of Marriages, of the Burgher Senate, of the Orphan Chamber, Weights and Measures, &c.

This description must have been written by one of the staff attached to Lord Macartney and gives many statistics that could only be obtained by government officials. Possibly it was made for the guidance of the incoming Governor.

1131 DIARY OF OFFICIAL BUSINESS at the Castle of Good Hope in South Africa, from November 1st to November 20th, 1798.—PRO-CLAMATIONS of Lord Macartney from November 3rd to November 19th, 1798.—COPIES OF OFFICIAL LETTERS written on behalf of Lord Macartney by his Secretaries, from October 28th to November 20th, 1798. 4to., MS., pp. 64; old calf 1798

1132 LETTER BOOK. The Original Entry Book of Letters of Lord Macartney, as Governor of the Cape, addressed to the Rt. Hon. Henry Dundas, Secretary of State, on the Affairs of the Colony, from February 9, 1797 to Nov. 19, 1798, with one letter after he left the Cape, dated 25 Apr. 1801. Folio, MS., pp. 104, rough calf, with the bookplate of Lord Macartney 1797-1801 70 0

A most important volume of State letters, in which are unfolded the measures he took as the first Governor of the Cape after it came under British rule.

1133 — Original Entry Book of Letters of Lord Macartney, while Governor of the Cape, addressed to various Statesmen, Admirals, Generals, Governors, and others on affairs of State from February 9 1797 to November 2 1798. Folio, MS., pp. 166, with the bookplate of Lord Macartney; rough calf 1797-98

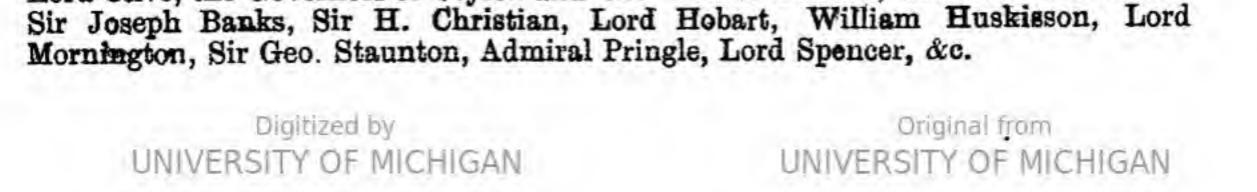
An important volume for the history of the Cape at this period. Among the very numerous people to whom the letters are addressed are Hen. Dundas, Lord Clive, the Governors of Ceylon and the Isle de France, the East India Co.,

1798 75 0 0

75 0 0

0

35 0 0



MACARTNEY MSS., continued :-

1134 PROCLAMATIONS: Copies of all the Proclamations and Public Papers issued and published at the Cape of Good Hope during the Government of Lord Macartney. Folio, MS,, pp. 171; calf 1797-98 60

These proclamations, which were issued between May 1797 and November 1798, show the firm constructive policy adopted by Lord Macartney in the government of the Cape. They deal with such varied subjects as cattle stealing by the Bosjesmen and a consequent punitive expedition, the publication of a list of names of inhabitants who had so far refused to take the oath of allegiance, regulation of the duties of Veldwacht-meesters, the repair of roads, Stamp duties, etc.

1135 SKETCHES OF THE POLITICAL AND COMMERCIAL HISTORY OF THE CAPE OF GOOD HOPE. Folio, MS., pp. 431, calf 1796 105

This volume was evidently drawn up for the instruction of Lord Macartney on his appointment in 1796, as Governor of the Cape. The flyleaf has the following inscription: "For the Right Honble Lord Macartney, &c. John Bruce, India Office, Whitehall Dec. 17. 1796." Lord Macartney has inserted a great many interesting marginal notes, chiefly corrections and additions.

CONTENTS

Geographical description of the Cape of Good Hope, and progress of the Dutch in forming it into a settlement—Of the Productions of the Cape as furnishing articles for subsistence and for Trade—Of the Civil, Criminal, and Financial System of the Dutch at the Cape—Military Establishments of the Cape Plans for the Government and Trade of the Cape, *first* as considered to be a Dependency of the Crown, without the East India Company's Limits, and next as engrafted upon their privilege, but under regulations calculated to promote the Commercial prosperity of the British Isles—Description of parts of the Cape—Hottentot divisions of the Country—General Aspect of the Country—Hottentots, their manners, civilization, government, their employment as irregular troops by the Dutch—Unsuccessful attempts of the Portuguese to form a settlement at the Cape—First attempts of the Dutch for this purpose—Van Reibeck establishes a Colony—Van-der-Stel forms the Establishment which, with a few alterations by the Commissioners in 1785 and 1792,

£ s. d.

0

0

0

0

0

6

0

0

4 14

0 10

has continued to the late conquest by Britain, &c. &c.

1136 MELLISS (J. C.). St. Helena: a physical, historical, and topographical Description of the Island. Roy. 8vo., a coloured copy, pp. xiv, 426, with maps and more than 50 plates of Zoology and Botany; half calf 1875 1 8 0 Uncoloured copies should be avoided.

1137 MESA (Sebastian de). Iornada De Africa Por El Rey Don Sebastian Y Vnion Del Reyno De Portugal A La Corona De Castilla. Autor.. Sebastian de Mesa... En Barcelona, Por Pedro Lacaualleria. Año 1630.—San Roman (A. de). Iornada Y Muerte Del Rey Don Sebastian De Portugal, Sacada De las obras del Franchi, ciudadano de Genoua, y otros muchos papeles autenticos. Por Fray Antonio de san Roman... Año 1603. En Valladolid, Por los herederos de Iuan Yñiguez de Lequerica... Sm. 4to., old calf 1603-30 5

1138 MILLAIS (J. G.). A Breath from the Veldt. Impl. 4to., FIRST EDITION, with 25 plates, and 125 illustrations in the text; buckram 1895

1139 MOORE (J. E. S.). To the Mountains of the Moon. Being an account of the modern aspect of Central Africa. 8vo., with 3 maps and a great number of illustrations; cloth 1901

An account of the Tanganyika Expedition. Presentation copy from the author.

1140 NICOLLS (J. A.) and W. EGLINGTON. The Sportsman in South Africa. 8vo., with 12 plates; cloth (pub. 10s net) Presentation copy with the author's inscription. 1892 0 6 0

1141 NUÑEZ DE LA PEÑA (Juan). Conquista Y Antiguedades De Las Islas De La Gran Canaria Y Su Descripcion . . . Compuesto Por . . Don Iuan Nuñez de la Peña, natural de la dicha Isla . . . Año 1676 . . . En Madrid : En la Imprenta Real . Acosta de Florian Amsson . . . Sm. 4to., bound Madrid, 1676 1

One of the standard books upon an interesting subject.

1142 PARK (Mungo). Travels in the Interior Districts of Africa, 1795-7. 4to., with 2 maps, 6 plates, and 2 pages of music, but lacking portrait;



	 Anx (Mungo), continued:—			
	of Mr. Park, 1815-2 vols., 4to., with portrait, 4 maps, 5 plates and 2	0	10	0
1144	of the Hottentots and Caffraria in the years 1777, 8, and 9. 4to., with	1	15	0
1145			10 C 10 C 10 C	0
1146		7	0	0
1147	described in the text. PEEL (C. V. A.). Somaliland. Being an Account of Two Expeditions into the Far Interior, together with a complete List of every Animal and Bird known to inhabit that country. Roy. 8vo., with map, 5 plates and many other illustrations; cloth 1900	0	7	6
1148	PETERMANN (Augustus). An Account of the Expedition to Central Africa, performed under Messrs. Richardson, Barth, Overweg & Vogel, in the years 1850-3. Impl. folio, with frontispiece (containing a map, 4 portraits, and views), and two maps, one of them folding in three;	1	0	0
1149		0	15	0
1150		0	1	6
1151	with 37 plates; cloth The investigations which are described in this volume were undertaken during the spring and summer of 1905 at the invitation and with the support of the British	0	14	0
	Lat. 10° N. and 20° S., and east of Long. 25°. Atlas folio, 13 maps; unbd. (pub. 25s) Published under the authority of the Royal Geographical Society.	0	10	0
1153	with Travels in Egypt. Post 8vo., with frontispiece; some leaves a	1	8	0
1154	Western Coast of Africa 1815. With an Account of Tombuctoo, and of the hitherto undiscovered city of Wassanah. 4to., with folding	0	5	0
1155	African Wanderings of an American Hunter-Naturalist. 8vo., with	0	12	`0
1156	ROSCOE (Rev. John). The Baganda: An Account of their Native Cus- toms and Beliefs. 8vo., with 82 illustrations; cloth 1911 The author was for twenty-five years a missionary in the heart of Africa, and in this book he describes the social and religious life of the Baganda before their			
1157	ST. HELENA. Views of Saint Helena. By George Hutchins Bellasis, Esq. Oblong folio, sd. The views are six in number, all coloured, and bear the following titles: St. Helena from the sea; The Roads; Scene from the Castle Terrace; Plantation House, the country-residence of the Governor; Friar Rock, Friar Valley; Column Lot, Fairy Island, Sandy Bay. The views are engraved by Robert Havell.	3	3	0
1158	SAUGNIER. Relations de Plusieurs Voyages a la Cote d'Afrique Tirées des Journaux de M. Saugnier. 8vo., with large folding map of			



		£	8.	d.
1159	SCHWEINFURTH (Dr. Georg.) Artes Africanae. Illustrations and Dez scriptions of Productions of the Industrial Arts of Central African Tribes. Impl. 4to., with 21 lithographed plates, and descriptive text in English and German; bds. Leipzig, 1875	0	15	0
1160	SELOUS (F. C.). A Hunter's Wanderings in Africa, being a narrative of nine years spent amongst the Game of the far interior of South Africa. Third edition. Svo., with 19 plates; cloth 1893	0	12	0
1161	——————————————————————————————————————	0	5	(
1162	SMITH (A.). Illustrations of the Zoology of South Africa. 5 vols., roy. 4to., with 278 plates, all but four or five being coloured; cloth, uncut 1849	28	0	0
1163	SPARRMAN (A.). A Voyage to the Cape of Good Hope, towards the Antarctic Polar Circle, and round the World: but chiefly into the Country of the Hottentots and Caffres, 1772-1776. Translated from the Swedish. 2 vols. in 1, 4to., with map and 10 plates; half calf			
	1785	1	05	(
1164	the same. 2 vols., 4to., calf 1785	1	5	(
1165		1	15	(
1166		1	10	
1167		1	5	

1168 STANLEY (H. M.). In Darkest Africa : or the Quest, Rescue, and Retreat of Emin, Governor of Equatoria. 2 vols., 8vo., with 3 folding maps 7 1890 0 6 and many plates; cloth 1169 SWAYNE (H. G. C.). Seventeen Trips through Somáliland. A Record of Exploration & Big Game Shooting, 1885 to 1893. 8vo., with 2 maps and other illustrations; buckram 8 6 1895.0 1170 TAFILETTA. A Short and Strange Relation Of some part of the Life Of Tafiletta, The Great Conqueror and Emperor Of Barbary. By one that hath lately been in His Majesties Service in that Country. London: Printed by T. N. for Samuel Lowndes . . . 1669. Sm. 4to., pp. 26; bds. 0 18 1669 0 This so-called Tafiletta was the Emperor Mulai Rashid. 1171 TANGIER. A Brief Relation Of The Present State Of Tangier, And of the Advantages which . . the Earle of Tiveot Has Obteyned against Gayland . . . London, Printed by T. Mabb . . . 1664. Sm. 4to., 8 pp., calf neat 16640 12 6 1172 - A Discourse Touching Tanger: In A Letter To A Person of Quality. To which is added, The Interest of Tanger: By another Hand. London, Printed in the Year MDCLXXX. Sm. 4to., calf neat 0 15 1680 0 1173 TELLEZ (B.). Historia Geral De Ethiopia A Alta, Ou Preste Ioam, E Do Que Nella Obraram . Os Padres Da Companhia De Iesus. Composta Na Mesma Ethiopia, Pelo Padre Manoel D' Almeyda . . . Abreviada Com Nova Releycam, E Methodo, Pelo Padre Balthezar Tellez. Em Coimbra . . . Na Officina de Manoel Dias . . . Anno . . de mil & seyscentos y sessenta. Sm. folio, with engraved title (coloured by hand) and 2 maps; a good copy in the original calf binding; VERY 12 12 0 SCARCE Coimbra, 1660 Perhaps the most important of all old geographical and historical books relating to Abyssinia. Brunet mentions but one map. Copies with both are exceedingly rare.

"On trouve difficilement des exemplaires de cette histoire, laquelle passe pour



1174 TRACTS. The Importance of effectually supporting the Royal African Company of England impartially considered; shewing, that a Free and Open Trade to Africa, and the Support and Preservation of the British Colonies and Plantations in America, depend upon maintaining the Forts and Settlements, Rights and Priviledges belonging to that Corporation, against the Encroachments of the French, and all other Foreign Rivals in that Trade. The Second Edition . . . (Half-tifle, title and pp. 1-47; with a large folding map of the west coast of Africa, in which is inset a separate map of the Gold Coast upon a larger scale; and a smaller one of that part of the coast of Africa granted to the Royal African Company), 1745-The African Trade the great Pillar and Support of the British Plantation Trade in America : shewing, that our Loss by being beat out of all the Foreign Markets for Sugar and . Indigo by the French, has been owing to the Neglect of our African Trade . . . that the Support and Security of the Negroe-Trade depends on the due and effectual Support of the Royal African Company . . . that the Difficulties and Discouragements which the said Company labours under threatens the absolute Loss of the Negroe Trade . . . and consequently the total Ruin of all the British Plantations in America: and also, What the Royal African Company have a natural Right to hope for this Session of Parliament from their Country . . . (Title and pp. 1-44), 1745-A short View of the Dispute between the Merchants of London, Bristol, and Liverpool, and the Advocates of a new Joint-Stock Company concerning the Regulation of the African Trade. (Title and pp. 1-18), 1750

In 1 vol., sm. 4to., bound up with the tracts mentioned below; old 1745-50 13 13 calf From the Strawberry Hill Collection, with Horace Walpole's bookplate and a list of the contents in his handwriting inside cover. In the same volume are : Rudd (S.), Certain Method to know the Disease, 1742-The most important Transactions of the Sixth Session of the First Parliament of George II. Containing the Excise Bill for repealing Subsidies on Tobacco, etc. Third edition [1733]-The Two Candidates: or, Charge and Discharge [1749]-T..t.m and V..d.t. A Collection of the Advertisements and Hand-Bills published on both sides during the Election for the City of Westminster [1749]-The King's Speech a Thousand Years hence, 1743-A View of the Taxes, Funds and Publick Revenues of England, 1743-The Plan of an Academy for the better Cultivation of Painting, Sculpture, etc. [the origin of the Royal Academy], 1755-A Parallel between the Power of a King of England and that of a Statholder of the United Provinces, 1754.

141

0

5 0

0 8 6

0 15

17 17 0

0

0

s. d.

£

1175 TUCKEY (Capt. J. K.). Narrative of an Expedition to explore the River Zaire, usually called the Congo, in South Africa, in 1816, to which is added the Journal of Professor Smith, and an Appendix containing the Natural History. 4to., with map and 13 plates; bound 1818


1176 TULLY (R.). Narrative of a Ten Years' Residence at Tripoli in Africa. 4to., with map and 5 coloured plates; a fine copy in calf gilt 1816

- 1177 the same. Second Edition. 4to., with map and 7 coloured plates; half calf neat 0 10 0
- 1178 VIERA Y CLAVIJO (José de). Noticias de la Historia general de las Islas Canarias. Nueva edicion corregida y aumentada por el autor. 4 vols., roy. 8vo., half bound Santa Cruz, 1858-63

1179 VUES D'AFRIQUE MERIDIONALE. Oblong folio, 4 BEAUTIFULLY COLOURED PLATES, with a leaf of descriptions; sewed, A VERY FINE CLEAN COPY (1803?)

CONTENTS: Vue d'une habitation de Cafres, sur la Côte méridionale d'Afrique: Hordes de Cafres en Voyage; Conférence du Général J. W. Janssens, Gouverneur du Cap de Bonne-Espérance, avec Gäika, chef supérieur des Cafres . . . Mai 1803; Vue du Fort Frédéric et de tout l'établissement Militaire, près de la baie d'Algoa.

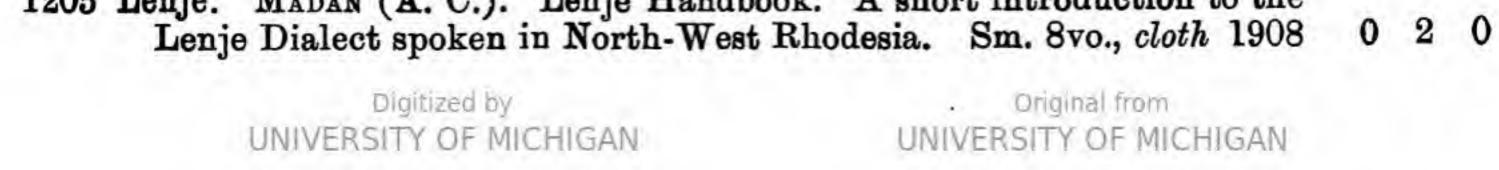
1180 WEEKS (John H.). Among Congo Caunibals: Experiences, Impressions, and Adventures during a thirty years' Sojourn amongst the Boloki and other Congo Tribes, with a Description of their curious Habits, Customs, Religion and Laws. 8vo., with map and 54 illustrations;



		£	8.	d.
1181	WERNER (A.). Natives of British Central Africa. 8vo., with 32 plates; cloth (pub. 6s net) 1906	0	3	0
1182	WESTERMARCK (E.). Marriage Ceremonies in Morocco. 8vo., cloth 1914	1.1.1	12	
1183	WHITAKER (J. I. S.). The Birds of Tunisia, being a History of the Birds found in the Regency of Tunis. 2 vols., impl. 8vo., with 4 views, 2 maps, and 15 coloured plates; half morocco neat, gilt tops, uncut		16	0
1104	The edition consists of 250 copies only.			
1184	WINDUS (John). A Journey to Mequinez: the Residence of the present Emperor of Fez and Morocco, on the Occasion of Commodore Stewart's Embassy thither for the Redemption of the British Captives in 1721. 8vo., LARGE PAPER, with 6 folding plates; calf, neatly rebacked 1725	0	12	6
1185	WINGATE (F. R.). Mahdiism and the Egyptian Sudan. 8vo., with 30 maps and plans, including a folding map in pocket; cloth; VERY SCARCE 1891	2	5	0
1186	WOLLASTON (A. F. R.). From Ruwenzori to the Congo. A Naturalist's			
	Journey across Africa. 8vo., with 2 maps and 48 plates; cloth 1908	0	6	0
	A ful and T an average			
	African Languages			
	BLEEK (W. H. I.). A Comparative Grammar of South African Languages. 2 parts in 1 vol., 8vo., blue calf CLARKE (John). Specimens of Dialects: short Vocabularies of	0	10	0

Languages and notes of countries and customs in Africa. 8vo., 104 pp., sd. 1189 KRAPF (J. L.). Vocabulary of Six East-African Languages (Kisuáheli, 1849 0 2

Kiníka, Kikámba, Kipokómo, Kihiáu, Kigálla). Roy. 4to., cloth			
Tübingen, 1850	0	4	6
1190 MIGEOD (F. W. H.). The Languages of West Africa. 2 vols. 8vo.,			2
cloth 1911-13	1	5	0
1191 Angolan. CANNECATTIM (Bern. Maria de). Diccionario da Lingua Bunda			
ou Angolense, explicada na Portugueza, e Latina. Sm. 4to., Spanish			
calf Lisbon, 1804	0	17	6
1192 Bambara. BAZIN (H.). Dictionnaire Bambara-Français, précedé d'un			
abrégé de GRAMMAIRE BAMBARA. 8vo., pp. xxiv and 693; sewed			
Paris, 1906	0	15	0
1193 BINGER (G.), Essai sur la langue Bambara, suivi d'un vocabulaire.			
12mo., cloth	0	3	6
1194 Fiote (Congo). VISSEY (A.). Grammaire fiote. Sm. 8vo., cloth	0	3 2	6
1195 — Dictionnaire français-flot. Sm. 8vo., cloth	0	3	6
1196 — Dictionnaire français-fiot (dialecte du Kakongo). Sm. 8vo.,			
cloth	0	3	6
1197 — Dictinnaire fiot-français. Sm. 8vo., cloth	0	5	0
1198 Hausa (West Central Africa). DELAFOSSE (M.). Manuel de la langue			
Haonssa. 16mo., sewed 1901	0	5	0
1199 ROBINSON (C. H.). Dictionary of the Hausa Language. Vol. I.			
Hausa-English. Second edition. 8vo., cloth Cambridge, 1906	0	7	6
Kafir—see Zulu.			
1200 Kirundi. MÉNARD (F.). Grammaire Kirundi. 18mo., bds.	0	5	0
1201 — Dictionnaire Français-Kirundi et Kirundi-Français. 12mo.,			
cloth	0	8	0
1202 — Guide de la Conversation Kirundi. 12mo., bds.	0	4	0
1203 Kanuri. KOELLE (Rev. S. W.). Grammar of Bornu or Kā'nurī		197	1
Language. 8vo., cloth 1854	0	4	0
1204 Lala-Lamba. MADAN (A. C.). Lala-Lamba Handbook. A short Intro-			
duction to the South-Western division of the Wisa-Lala Dialect of	12		
Northern Rhodesia. Sm. 8vo., cloth 1908	0	2	0
1205 Lenie MADAN (A.C.). Lenie Handbook. A short introduction to the			



		8.	d.
1206 Malagasi (Madagascar). DICTIONNAIRE Français-Malgache, rédigé les Missionaires Catholiques adapté aux dialectes de toute provinces. 12mo., 850 pp., sewed Ile Bourbon, 1	es les	15	0
1207 Nubian (E. Africa). LEPSIUS (R.). Nubische Grammatik [und Wö buch] mit Einleitung über die Völker und Sprachen Afrikas. pp. 506; cloth Berlin,	8vo.,	16	0
1208 Pongoné. DELORME. Dictionnaire français-pongoné. 12mo., sewe	<i>d</i> 0	8	0
1209 Poul. FAIDHERBE. Grammaire et Vocabulaire de la langue I Deuxième édition. 12mo., cloth	Poul.	3	6
1210 Swahili. DELAUNAY. Grammaire Swahili. 12mo., bds.	C	4	0
1211 MADAN (A. C.). English-Swahili Dictionary. Second edition, rev Cr. 8vo., pp. xvi and 462; cloth Oxford,		5	0
1212 SACLEUX. Dictionnaire français-swahili. 8vo., bound	1	. 0	0
1213 Woloffe (Senegambia). BOILAT. Grammaire de la langue Wol 8vo., sewed		16	0
1214 Yoruba (West Africa). CROWTHER (S.). Vocabulary of the You Language. English-Yoruba and Yoruba-English. 8vo., cloth	n. d. 0	5	0
1215 Zulu and Kafir. BOYCE (W. B.). A Grammar of the Kafir Langu 4to., cloth, FIRST EDITION AND SCARCE Graham's Town,		10	0
1216 ———————————————————————————————————		3	0
1217 CALLAWAY. The Religious System of the Amazulu; in their words, with a Translation into English, and Notes. Parts 1 an	nd 2.	10	0
8vo., sewed; SCARCE Part I The Tradition of Creation : II Ancestor Worshin	08-9 0	10	0

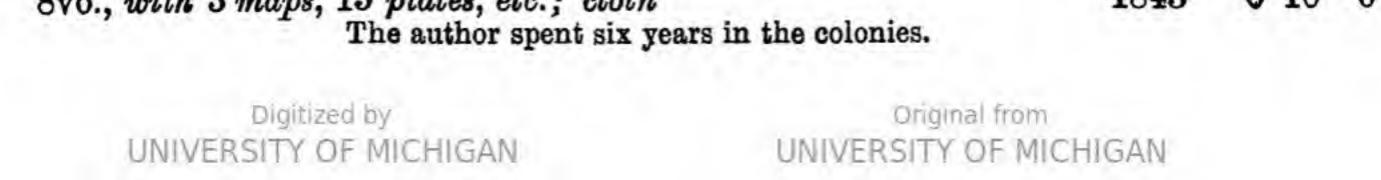
0 16 0

Tare I. The frauton of oreanon, II. micesor worship.

- 1218 DÖHNE (J. L.). A Zulu-Kaffir Dictionary etymologically explained, with copious illustrations and examples, preceded by an introduction on the Zulu-Kaffir Language. 8vo., pp. xlii and 417, double columns; sewed Cape Town, 1857
- 1219 GROUT (Lewis). The Isizulu. A Grammar of the Zulu Language; accompanied with a Historical Introduction, also with an appendix. 8vo., pp. lii and 432; half calf Natal, 1859 0 10 0
- 1220 SCHREUDER (H. P. S.). Grammatik for Zulu-Sproget. Med Fortale og Anmærkninger af C. A. Holmboe. 8vo., Christiania, 1850.— A MS. English Translation of the same, 100 pages. Folio--bound together in 1 vol., folio, cloth 1850 2 16 0

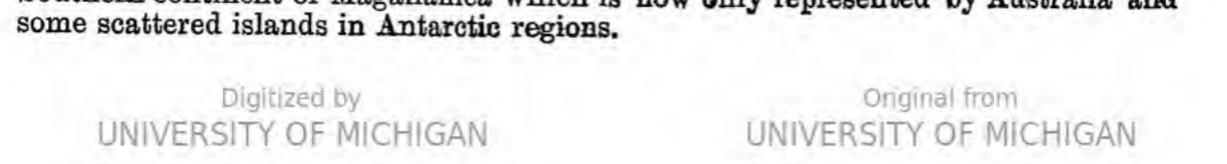
VI. AUSTRALASIA

1221	ALERT VOYAGE. Report on the Zoological Collections made in the Indo- Pacific Ocean during the Voyage of H.M.S. "Alert," 1881-82. 8vo., with 54 plates; cloth British Museum, 1884	1	10	0
1222	ANGAS (G. F.). South Australia illustrated. Impl. folio, with frontispiece and 60 coloured plates; A SUBSCRIBER'S COPY, in the 10 original parts, or half morocco 1847	9	0	0
1223	——————————————————————————————————————			
1224	Date on frontispiece, 1846,—date on title, 1847 ——Views of the Gold Regions of Australia. Drawn on the spot by	15	0	0
	G. F. Angus (sic). Folio, 6 lithographic plates; bds., RARE 1851	2	5	0
1225	AUSTRALIA DIRECTORY (The). Containing Directions for the Southern Shores of Australia, including Bass Strait and Van Diemen's Land. Vol. I, 8vo., half russia 1830	0	3	6
1226	BACKHOUSE (J.). A Narrative of a Visit to the Australian Colonies. 8vo., with 3 maps, 15 plates, etc.; cloth 1843	0	10	0



1227	BAHR (P. H.). Filariasis and Elephantiasis in Fiji, being a Report to the London School of Tropical Medicine. Roy. 8vo., with map,	£	8.	d.
1228	Coloured and other illustrations; sewed 1912 BANNISTER (S.). British Colonization and Coloured Tribes. Post 8vo.,	0	6	0
	cloth The author was at one time Attorney-General of New South Wales.	0	9	0
1229	BARRINGTON (George). A Voyage to New South Wales; with a Descrip- tion of the Country, Manners, Customs, Religion, etc., of the Natives. Svo., frontispiece, engraved title, letterpress title which bears "the fourth edition," and text (pp. 13-140), sd., uncut The engraved title has "A Voyage to Botany Bay" instead of "A Voyage to New South Wales."	1	1	0
	An Account of a Voyage to New South Wales. 8vo., with portrait, engraved title, map and 9 coloured plates; boards, uncut 1810 The History of New South Wales. 97 wells.	0	16	0
1201	The History of New South Wales. 8vo., 27 preliminary leaves and 505 pp., with 14 coloured plates; calf extra, gilt edges; FINE COPY 1802	1	10	0
	Of the two extra preliminary leaves (27 instead of 25) one is a list of the prints which ought to be in the book, and the second is Directions to the Binder, which was intended to be cancelled.		38	
1232	BARTON (G. B.) and A. BRITTON. History of New South Wales from the			
	Records. Vols. I—II. 8vo., with many maps and illustrations; half morocco Published by the Government of New South Wales on the occasion of the Colony's centenary. Vol. I: Governor Phillip, 1783-9, by G. B. Barton; II: Phillip and Grose, by Alexander Britton.	0	18	0
1233	BELL (J. M.). The Wilds of Maoriland. 8vo., pp. xiii and 257, with 8 maps and 50 plates (8 coloured); cloth 1914	0	15	0
1234	BENNETT (George). Wanderings in New South Wales, Batavia, Pedir Coast, Singapore, and China; being the Journal of a Naturalist 1832-4. 2 vols., 8vo., with frontispieces; bds. 1834	0	10	0
1235	BISCHOFF (J.). Sketch of the History of Van Diemen's Land. 8vo., with large folding map and 2 plates; bds. 1832	0		0
1236	BLEEKER (P.). Atlas Ichthyologique des Indes Orientales Néêr- landaises. Vols. I-VIII and part of vol. IX, folio, all published, with 420 coloured plates mounted on guards; half brown morocco, very			U
	neat (pub. 500 florins, unbd.) A work conceived and executed on a most imposing scale and ranking with Bloch's great work in beauty and importance.	25	0	0
1237	BLIGH (William). A Voyage to the South Sea in His Majesty's Ship the Bounty including an account of the mutiny and the subsequent voyage From Tosoa, one of the Friendly Islands, to Timor, a Dutch Settlement in the East Indies Roy. 4to., with			
1020	8 plates; russia, gilt edges 1792		10	0
		0	12	6
1940	Kalthoeber 1771	6	10	0
	BRAIM (T. H.). A History of New South Wales to the close of 1844. 2 vols., 8vo., with a frontispiece; cloth 1846	1	1	0
1241	BRIGHAM (W. T.). An Index to the Islands of the Pacific Ocean. 4to., with 24 outline maps and 12 illustrations in the text; sewed		40	
1242	[BROSSES (Charles de)] Histoire des Navigations aux Terres Australes	0	7	0
	2 vols., 4to., with 7 maps; calf An account of all the voyages (beginning with the second expedition of Vespucci, and ending with 1747), in which navigators touched upon the supposed great Southern continent of Magallanica which is now only represented by Australia and	3	3	0

•

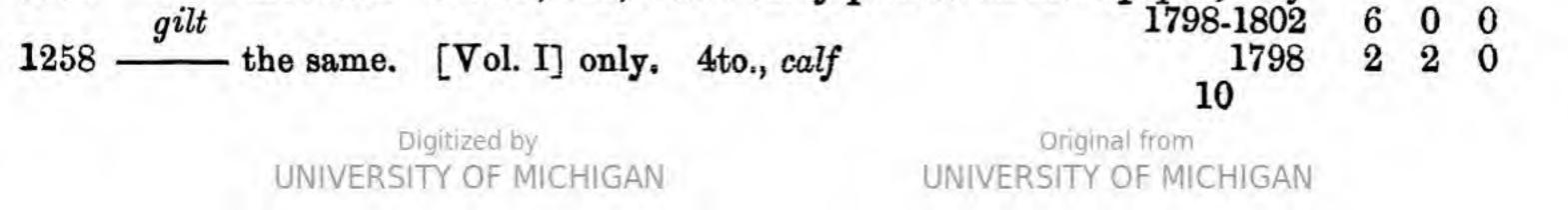


VI.	AU	STRA	LA	SIA
	_			

		£	8.	d.
1243	BROWN (George). Melanesians and Polynesians. Their Life Histories described and compared. 8vo., pp. xv and 451, with 70 illustrations; cloth 1910		12	
	The author's acquaintance with the natives of the East and West Pacific extends over forty-eight years, and as he speaks the Samoan, Tongan, Fijian, and New Britain languages, he has been enabled to obtain a great deal of information from native sources about their manners and customs.		92	
1244	BUCHANAN (J.). The indigenous Grasses of New Zealand. Folio, with 64 plates; 6 pts. in 3, as issued (pub. £3. 3s)		2.5	
1245	Wellington, N.Z., 1880 BULLER (Sir W. L.). A History of the Birds of New Zealand. Roy. 4to., FIRST EDITION, with frontispiece, woodcuts, and 35 hand-coloured	1	12	0
52.45	plates by Keulemans; half morocco The plates of the second edition were colour-printed.	5	0	0
1246	——————————————————————————————————————	•	•	0
1247	Keulemans; in 13 parts, sd. 1888 ——————————————————————————————————	9	0	0
	scription price, £6. 6s net) 1905	5	0	0
1248	Manual of the Birds of New Zealand. Large 8vo., with numer-	•	10	0
1940	ous illustrations; cloth Wellington, N.Z., 1882		10	and the second second
The second second second	CABATON (A.). Les Indes Néerlandaises. 8vo., with map; sewed	0	6	6
1250	[CALLANDER (J.)]. Terra Australis Cognita; or, Voyages to the Terra Australis, or Southern Hemisphere, during the Sixteenth, Seventeenth, and Eighteenth Centuries. 3 vols., 8vo., with 3 maps; old calf Edinburgh, 1766-68	6	16	6
		U	10	0

145

- 1251 CAMPBELL (A. J.). Nests and Eggs of Australian Birds including the Geographical Distribution of the Species. 2 pts. or vols., roy. 8vo., pp. xl, 1102, with portraits of John Gould and the Author, map, 130 illustrations from photographs of Nests and Eggs, and 27 coloured plates containing over 200 figures of Eggs; cloth (pub. £3. 3s net) 2 8 Sheffield, 1901 0 1252 CANTERBURY. List of Original Land Purchasers, and Holders of Pasturage Runs; to accompany map of the Canterbury Province, New Zealand. 8vo., pp. 10, with a large folding map of the Province, with inset of Christchurch on a larger scale, mounted on linen; cloth 1856 1 15 0 1253 CHRISTMAS ISLAND. Monograph of Christmas Island (Indian Ocean). Physical Features and Geology, with Descriptions of the Fauna and Flora. 8vo., with 22 plates (7 coloured), map, and 27 illustrations in 0 the text; cloth British Museum, 1900 0 1 1254 [COLLIER (J.)]. The Literature relating to New Zealand : A Bibliography. 8vo., cloth Wellington, 1889 0 6 7 1255 COLLINGRIDGE (George). The Discovery of Australia : a critical, documentary, and historical investigation. Roy. 4to., with numerous woodcuts and 12 large maps; cloth Melbourne, 1895 7 6 0 1256 COLLINS (David). An Account of the English Colony in New South Wales: with remarks on the dispositions, customs, manners, etc. of the native inhabitants of that country. To which are added some particulars of New Zealand compiled from the MSS. of Lieut. Governor King [and an account of a Voyage performed by Capt. Flinders and Mr. Bass]. 2 vols., 4to., with 3 charts, 23 plates (those of Natural History being coloured) and 11 text-illustrations; calf 0 0 1798-1802 5 The earliest History of Australia as an English settlement. "The work, apart from its singular, almost painful interest as a narrative, is of especial value as the first official account of the infant colony."-D. N. B. 1257 —— the same. 2 vols., 4to., Vol. I being printed on thick paper; calf



COLLINS (David), Account of New South Wales, continued :-	£	8.	d.
1259 —— Second edition. 4to., half calf 1804	2	10	0
1260 —— the same. 4to., calf gilt 1804	2	17	6
1261 —— the same. 4to., with map and 33 plates; a fine copy in old red morocco, gilt edges 1804	3	3	0
1000 COOV (Castain Tamas) Washang and and and			

1262 COOK (Captain James). VOYAGES, THE THREE SERIES.

(1) HAWKESWORTH (John). An Account of the Voyages undertaken by the order of his present Majesty for making Discoveries in the Southern Hemisphere, and successfully performed by Commodore Byron, Captain Wallis, Captain Carteret, and CAPTAIN COOK (1764-71) . . . drawn up from the Journals . . . and from the Papers of JOSEPH BANKS. 3 vols., with 29 charts, maps, and views of islands, etc., and 23 plates of general views, incidents, objects, etc. 1773

(II) COOK. A Voyage towards the South Pole and round the World performed in the Resolution and Adventure 1772-75. Written by James Cook . . . In which is included Captain Furneaux's Narrative. 2 vols., with portrait of Cook, 49 plates of views, natives, natural history objects, etc., and 14 charts 1777

(III) COOK and KING. A Voyage to the Pacific Ocean in the years 1776-80, in three volumes, Vols. 1—11 written by Cook, Vol. 111 by Capt. James King. 3 vols., with 87 plates (of which 26 are charts etc.), all those which are of large size being bound in a separate roy. folio Atlas

8 vols., roy. 4to., russia, and a folio Atlas, half bound 1773-84 12 12 0 1263 — Catalogue of the different Specimens of Cloth collected in the three Voyages of Captain Cook to the Southern Hemisphere; with a particular Account of the Manner of the Manufacturing the same in the various Islands of the South Seas; partly extracted from Mr. Anderson and Reinhold Forster's Observations . . . Sm. 4to., with 39 SPECIMENS OF CLOTH; red levant morocco extra, by Rivière 1787 21 0 0

1264 —— Illustrations of the Botany of Captain Cook's Voyage Round the World in H.M.S. "Endeavour" in 1768-71. By the Rt. Hon. Sir Joseph Banks, and Dr. Daniel Solander. Part I, Australian Plants. Roy. folio, 101 copper-plates (after paintings by F. P. Nodder), with 31 pages of descriptive text edited by William Britten; bds.

Trustees of the British Museum, 1900 1 5

1265 —— the same. Part II. Australian Plants. Roy. folio, 142 copperplates, with 41 pages of descriptive text edited by William Britten; bds.

ib., 1901 · 1 15 0

0

0

ib., 1905

The Trustees of the British Museum have in this work printed the copper-plate engravings of the plants collected during Captain Cook's First and Second Voyages. These plates were made at the charge of Sir Joseph Banks, but have never been published before. The manuscript descriptions, which came into the possession of the Trustees together with the plates, are printed verbatim. Mr. Britten has carefully compared the plates and descriptions with the original drawings and the specimens in the Banksian Herbarium, and has added such information as these supply. He has also added determinations in accordance with the nomenclature at present adopted.

1267 COOK'S FIRST VOYAGE. A Journal of a Voyage round the World in His Majesty's Ship Endeavour, in the Years 1768-1771. Undertaken . . . at the Desire of the Royal Society . . . To which is added, A Concise Vocabulary of the Language of Otahitee . . . Sm. 4to., title + ii + 130 +[iii] pp.; unbound

> This is the first printed account of Cook's first voyage. It was probably written by B. Lauragais or Dr. John Hawkesworth. Though purporting to be the actual journal of one who made the voyage, it is a compilation: the first half indeed is mostly a paraphrase of parts of Sydney Parkinson's journal, which was not printed

1 10 0

5

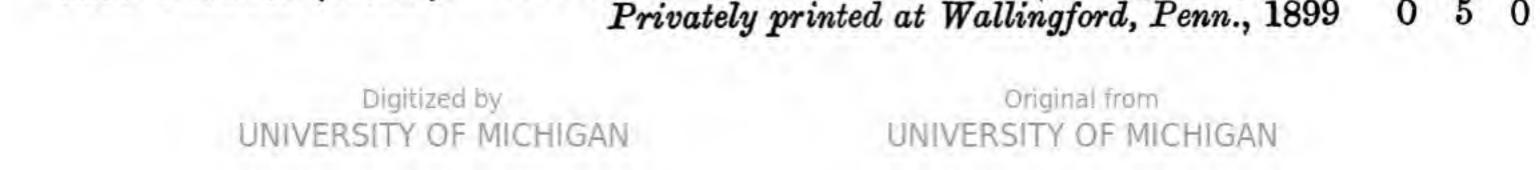
in full till 1773. Parkinson's name, nov	vever, is not mentioned at all.
Digitized by	Original from
UNIVERSITY OF MICHIGAN	UNIVERSITY OF MICHIGAN

VI. AUSTRALASIA

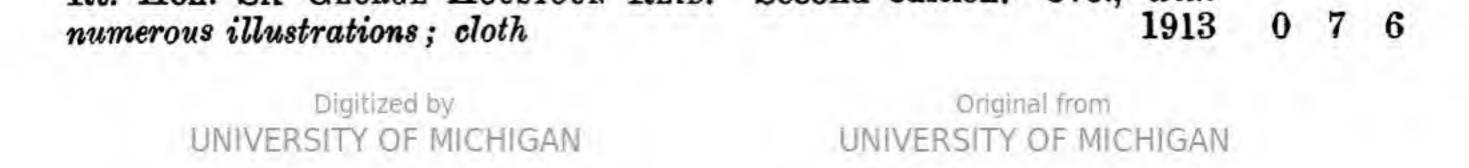
1268	COOK'S LAST VOYAGE. Journal of Captain Cook's last Voyage to the Pacific Ocean 1776-1779. 8vo., with map and 5 plates; half calf	£	8.	d.
	neat, uncut Probably written by John Ledyard, who was on board the Resolution as sergeant of the marines.	1	1	0
126	69 KIPPIS (Andrew). The Life of Captain James Cook. 4to., with portrait; calf rebacked 1788	1	1	0
1070	Autographs of Captain Cook, see post, p. 156			
1270	COOMBE (F.). Islands of Enchantment; many-sided Melanesia. Seen through many eyes. 8vo., with 100 photographs by J. W. Beattie; cloth A very interesting account of the Northern New Hebrides, the Banks Islands and the Torres Islands, Santa Cruz and the Reef Islands, and the Eastern	0	12	0
1271	Solomons. COWAN (J.). The Maoris of New Zealand. 8vo., with map and 63			
	illustrations from photographs and drawings; cloth Christchurch, 1910	0	15	0
1272	CRUISE (R. A.). Journal of a Ten Months' Residence in New Zealand. 8vo., with coloured plate; a fine copy in boards, uncut 1823	1	5	0
1273	CUNNINGHAM (P.). Two Years in New South Wales comprising Sketches of its Topography, Natural History, &c. &c. 2 vols.,			
1074	post $8vo.$, half calf 1827	0		0
		0	8	0 c
		0		
	8vo., with map; half calf 1827	0	1.1.1.2.1	6
.277	—— the same. 2 vols., post 8vo., bds., uncut 1827	0	10	C
1050	pp. xxviii, 487, with map, 2 chromo-lithographs of a Village Hall (Uji, Solomon Islands), 8 separate wood-engravings, 36 illustrations in the text, and 50 (Birds 21, Reptiles 4, Fishes 10, Shells 7, Insects, 8) plates by Smit and others, of which 41 are coloured; cloth; VERY SCARCE 1873	3	10	0
1279	DAVIS (John). Tracks of McKinlay and party across Australia, edited from Mr. Davis's manuscript journal by William Westgarth. 8vo., with map and 15 plates; cloth 1863	0	15	c
1280	DAWSON (Robert). The Present State of Australia. A Description of the Country, its advantages and prospects. Second edition. 8vo., boards 1831		15	
1281	EDEN (William), afterwards Lord Auckland. The History of New Holland, from its first discovery in 1616, to the present time, with a Description of Botany Bay, also an introductory Discourse on Banishment 8vo., xxiv and 254 pp. with 2 folding maps; hf.			,
1282	bd. 1787	1	8	0
	maps; hf. bd. The second edition has five leaves of additional matter added to the preface.	1	8	C
1283	B ELLIS (William). Polynesian Researches, during a Residence of nearly Six Years in the South Sea Islands. 2 vols., 8vo., with 2 maps,	0	10	
1284	4 "EREBUS" AND "TERROR." On the Flora of Australia, its Origin, Affinities, and Distribution; being an introductory Essay to the Flora of Tasmania. By J. D. Hooker. 1859.—Introductory Essay to the			
	Flora of New Zealand.—in 1 vol., roy. 4to., cloth; scarce 1859, etc. Each of the above is reprinted from the botanical section of the Antarctic Voyage of the Erebus and Terror. Bound up with the volume is J. Leidy's A Flora and Fauna within living Animals, 1851.	1	12	(
1285	5 ERSKINE (J. E.). Journal of a Cruise among the Islands of the Western Pacific. 8vo., with map, 7 plates and other illustrations; half red morocco 1853	1	5	(
1986	EYLMANN (Erhardt), Die Eingehorenen der Kolonie Sud Australien.			



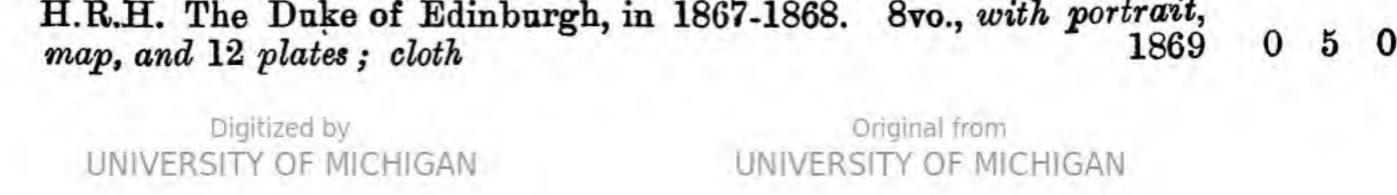
	£	8,	a
1287 FAVENC (Ernest). The History of Australian Exploration, 1788-1888. Roy. 8vo., with seven folding maps and facsimiles; cloth	2	•.	u.
London and Sydney, 1888 This volume is compiled from state documents and was issued under the	0	10	0
auspices of the Governments of the Australian colonies.			
1288 FIELD (Barron). Geographical Memoirs on New South Wales, by various hands. 8vo., with 4 maps and 3 plates; calf 1825	0	18	0
1289 FINSCH (O.). Samoafahrten. Reisen in Kaiser Wilhelms-Land und Englisch-Neu-Guinea in den Jahren 1884 u. 1885, an Bord des deutschen Dampfers "Samoa." 8vo., with 6. maps and 85 illustra- tions; half bound Leipzig, 1888	0	8	0
1290 [FLEURIEU (C. P. Claret, Comte de)]. Discoveries of the French in 1768 and 1769 to the South-East of New Guinea, with the subsequent visits to the same lands by English navigators to which is pre- fixed an historical abridgement of the Voyages and Discoveries of the Spaniards in the same seas, by M.***, translated from the French [by Archdeacon Nares]. Roy. 4to., with 11 maps; half calf 1791	2	0	0
1291 —— the same. Roy. 4to., bds., uncut 17 maps, half call 1791	2	07	6
A work of great historical value in regard to the islands lying eastward of Australia and New Guinea. The maps are arranged with great skill.	-		÷
1292 FLINDERS (Matthew). A Voyage to Terra Australis 1801, 1802, and 1803 in His Majesty's Ship The Investigator, and subsequently in the armed vessel Porpoise and Cumberland schooner. 2 vols., roy. 4to., with 9 plates of views, and an impl. folio atlas of 16 large charts,			ł
2 (4) plates of views of coasts, and 10 plates of plants; the text in cloth boards, uncut, the atlas sewed 1814	10	0	0
1293 — the same. 2 vols. roy. 4to., and impl. folio atlas; the text in			120
cloth boards uncut, the atlas in half russia 1814 In the atlas of this copy four charts are substituted by others which show the	9	9	0
discoveries made up to 1829. 1294 ————————————————————————————————————	11	11	0
1294* — the same. 2 vols., impl. 4to., LARGE PAPER, and roy. folio atlas; a beautiful copy, uniformly bound in russia gilt, inside borders, by Hering	19	19	0
1814 Flinders' voyage was one of the most important ever accomplished in those latitudes.	10	13	U
1295 Scorr (Ernest). The Life of Captain Matthew Flinders, R.N. 8vo. pp. xviii and 492, with 38 illustrations, portraits, maps, facsimiles, etc.; cloth Sydney, 1914	1	1	0
The first detailed account of the life of a great Englishman, written by the Professor of History in the University of Melbourne. "Up to this time his bio- graphy has not been written. There are, it is true, outlines of his career in various works of references, notably that contributed by Sir J. K. Laughton to the <i>Dictionary</i> of National Biography. But there is no book to which a reader can turn for a fairly full account of his achievements, and an estimate of his personality. Of all discoverers of leading rank Matthew Flinders is the only one about whom there is no ample and convenient record."			
1296 FORNANDER (A.). The Polynesian Race. Table of Contents and			
Bibliography, compiled by J. F. G. Stokes. With a brief Memoir of Fornander. 8vo., sewed Honolulu, 1909	0	7	6
1297 FREYCINET (Louis). Voyage de Découvertes aux Terres Australes: Navigation et Géographie. THE ATLAS separately, impl. folio, 32 maps;		10	0
bds. Some interesting English maps of Australia done in 1827, 1834, etc., are inserted. ————————————————————————————————————	1	10	0
1298 FUNAFUTI. The Atoll of Funafuti, Ellice Group: Its Zoology, Botany, and General Structure, based on Collections made by C. Hedley, 1896-1900. 8vo., with 27 plates; cloth			
Australian Museum, Sydney, n. d.	1	15	0
1299 FURNESS (W. H.). Folk Lore in Borneo. Sm. 4to., with 6 plates; cloth			



	GONZALEZ (F.). Voyage to Easter Island.—see HAKLUYT SOCIETY.	£	8.	d.
1300	II, 13. GOULD (J.). A Monograph of the Macropodidæ, or Family of Kangaroos. Impl. folio, with 30 coloured plates (two repaired); half green morocco, gilt top 1841-42		7	0
1301	Only pts. i-ii appeared and no title-page was ever issued. The title and dates given above were taken from a copy in parts which was once in my possession.	-		
	-Supplement. 1 vol., with 81 coloured plates, 1869-together 8 vols., impl. folio, a very fine copy in full green morocco extra, broad gold borders, gilt edges 0f the supplementary volume Mr. Gould printed a much smaller number than	275	0	0
1302	he printed of the seven volumes, and for this reason many copies of the work want the very important Supplement. ————————————————————————————————————			
	cloth 1865	1	8	0
1303	The Mammals of Australia. 3 vols., impl. folio, with 182 coloured plates; full dark green morocco extra, broad gold borders, gilt		0	0
	edges; a fine copy Uniform with the "BIRDS OF AUSTRALIA," no. 1301.	36	0	0
1304 1305	Presentation Copy Printed for the author, 1863	0	6	0
1909	including many new Species recently discovered in Australia. Com- pleted by R. Bowdler Sharpe. 5 vols., impl. folio, with 320 coloured	15	•	0
1306	plates; in 25 original pts.; SCARCE 1875-88 GREY (George). Journals of two Expeditions of Discovery in North- West and Western Australia, 1837-39 with observations on the condition of the aboriginal inhabitants. 2 vols., 8vo., with 2 large	40	0	0
	maps folded in a pocket, and numerous plates, some coloured; cloth, uncut 1841	1	10	0
1307	HARCUS (William). South Australia: Its History, Resources, and Pro- ductions. 8vo., with 2 folding maps and 66 plates; cloth 1876	0	2	6
1308	HAYDON (G. H.). Five Years' Experience in Australia Felix, comprising, a short Account of its early Settlement and its present Position, with many Particulars interesting to intending Emigrants. Roy. Svo., with			
1309	6 plates by H. Hainsselin; cloth HAYGARTH (H. W.). Recollections of Bush Life in Australia, during a	0	7	0
	Residence of Eight Years in the Interior. Post 8vo., half calf 1848 HODGKINSON (Clement). Australia, from Port Macquarie to Moreton	0	2	6
0000	Bay; with descriptions of the Natives. 8vo., with map and 7 plates;	0	12	0
1011	cloth 1845 the same. 8vo., half morocco gilt, gilt top, uncut 1845		16	
	 the same. Svo., half morocco gilt, gilt top, uncut 1845 HOSE (Charles) and William McDougall. The Pagan Tribes of Borneo: a Description of their Physical, Moral and Intellectual Condition with some discussion of their Ethnic Relations. With an appendix of the physical characters of the Races of Borneo. By A C. Haddon. 2 vols., 8vo., with 4 maps and 211 plates, 4 of which are in colour; cloth 	2		0
1313	HUNTER (John). An Historical Journal of the Transactions at Port Jackson and Norfolk Island, with the Discoveries which have been made in New South Wales and in the Southern Ocean since Phillip's Voyage and the Voyages from 1787 to 1792. 4to,		5	
	with map, chart, plan, and 14 engravings; calf 1793		15	
	——— the same. Roy. 4to., a larger copy in russia 1793		1	
	—— the same. Roy. 4to., half calf, gilt top, uncut, a fine copy 1793	2	10	0
		0	18	0
1911	Rt. Hon. Sir GEORGE HOUSTOUN REID. Second edition. 8vo., with			



1210	KER (Annie). Papuan Fairy Tales. Post Svo., with 13 plates; cloth 1910	£	s. 3		i
	KRUSENSTERN (A. I. de). Voyage autour du monde, fait dans les années 1803-1806, sur les vaisseaux la Nadiejeda et la Neva. 2 vols., 8vo., with the large folio Atlas containing 30 plates, charts, etc.; calf neat, the atlas hf. bd.	1		. (5
1321	LANG (John Dunmore). Historical and Statistical Account of New South Wales, as a Penal Settlement and as a Colony. 2 vols., post 8vo., with a map; bds., uncut 1834	0	6	. (D
1322		0	7		6
1323		0	10) (0
1324	 LA PÉROUSE (J. F. G. de). Voyage de La Pérouse autour du Monde, publié conformément au decret du 22 Avril 1791, et rédigé par M. L. A. Milet-Mureau. A Paris, de l'Imprimerie de la République. Au v (1797). 4 vols., roy. 4to., with portrait, half blue morocco gilt, uncut, and 1 roy. folio atlas of 69 maps and plates, half calf Paris, 1797 	5	() (0
1325		3		3 (0
1326	LEICHARDT (Ludwig). Journal of an Overland Expedition in Australia from Moreton Bay to Port Essington, 1844-5. 8vo., with plates and text-illustrations, and a large folding map in 3 sheets, in a calf case; calf gilt	2		2	0
1327	LORD HOWE ISLAND. Lord Howe Island. Its Zoology and Physical Characters. 8vo., with 10 plates; cloth	0	1()	G
1328	Australian Museum, Sydney, 1889 LUMHOLTZ (Carl). Among Cannibals. An Account of Four Years' Travels in Australia, and of Camp Life with the Aborigines of Queensland. 8vo., with portrait, 2 maps and a great number of illustrations: cloth			0	
	illustrations; cloth Presentation copy from the author. 1889		. 1	0	U
	[MACARTHUR (J.)]. New South Wales. Its Present State and Future Prospects. 8vo., with map; cloth 1837	0) {	8	6
1330	MACKELLAR (C. D.). Scented Isles and Coral Gardens: Torres Straits, German New Guinea and the Dutch East Indies. 8vo., with 53 plates (8 of which are in colours); cloth 1912 The book consists of a series of interesting letters, written some years ago, which describe at first hand a fascinating part of the world which is visited by few	() 1	5	0
1331	 Europeans. McNAB (Robert). The Old Whaling Days: a History of Southern New Zealand from 1830 to 1840. Svo., cloth Christchurch, N.Z., 1913 MAJOR (R. H.). Early Voyages to Terra Australis. 1859.—see 	(01	2	6
1 332	HAKLUYT SOCIETY. I, 25. 2 MATHEW (John). Eaglehawk and Crow. A Study of the Australian Aborigines, including an inquiry into their origins and a Survey of				
1 9 9 9	Australian languages. 8vo., pp. 288 with a linguistic map, and illustrations; cloth Neuropered Directory (Seedered Version 1959 See 940 mm.		0 1	0.0	0
1999	MELBOURNE Directory (Sands and Kenney's) for 1858. 8vo., 240 pp.; cloth MENDAÑA. Voyage to the Solomon Islands. 2 vols.—see HAKLUYT		0	2	6
	Society. II, 7-8.				
	MIDDLETON (Sir H.). Voyage to Bantam and the Maluco Islands. (1606), 1855.—see HAKLUYT SOCIETY. I, 19.				
1334	4 MILNER (J.) and O. W. BRIERLY. The Cruise of H.M.S. Galatea, Captain				



VI. AUSTRALASIA

		£.		d	
1335	MITCHELL (Major T. L.). Three Expeditions (1831-35) into the interior of Eastern Australia, with a description of the recently explored region of Australia Felix and of the present colony of New South Wales. 2 vols., 8vo., the titles engraved, maps and over 80	~	0.	w,	
1336	illustrations (margins of some of the plates foxed); half calf 1838 ——— the same. Second edition carefully revised. 2 vols., 8vo., the	1	5	0	
	title in letterpress with a different design, otherwise the maps and plates identical with those of the preceding : cloth 1839	1	5	0	
1337	One of the first important records of the exploration of Eastern Australia. —— Journal of an Expedition into the interior of Tropical Australia,				
1990	in search of a route from Sydney to the Gulf of Carpentaria. 8vo., with 7 maps, 12 plates, and 10 woodcuts; calf gilt 1848 Sir T. L. Mitchell was the first Surveyor-General of New South Wales.	0	18	0	
	MOORE (W. Harrison). The Constitutions of the Commonwealth of Australia. 8vo., cloth 1902	0	10	0	
1339	MORESBY (J.). Discoveries and surveys in New Guinea and the D'Entre- casteaux Islands. 8vo., with maps and plates ; cloth 1876	0	5	0	
1340	MORRIS (E. E.). Austral English. A Dictionary of Australasian Words, Phrases, and Usages; with those Aboriginal-Australian and Maori Words which have become incorporated in the language and the commoner scientific words that have had their origin in Australasia.				
1341	8vo., cloth (pub. 16s) MUNDY (Lt. Col. G. C.). Our Antipodes : or, Residence and Rambles in the Australian Colonies. With a Glimpse of the Gold Fields. Second		4		
1342	edition. 3 vols., 8vo., with 15 plates; cloth MURRAY (J. H. P.). Papua or British New Guinea. With an introduc- tion by Sir W. MacGregor. 8vo., with map and 32 illustrations, mostly full-page; cloth 1852 1912		12 15		
1343	MURRAY (T. B.). Pitcairn: the Island, the People, and the Pastor. To which is added a Short Notice of Norfolk Island. Post 8vo., with				
1344	16 plates; half calf NATIONAL AUSTRALASIAN CONVENTION. Official Report of the Debates (March and April, 1891) 15 parts, 8vo., sd. Sydney, 1891	0		0	
1345	NATIVE TRIBES (The) of South Australia. With an Introductionary Chapter by J. D. Woods. 8vo., with 8 tinted plates; half calf				
	Adelaide, 1879 COMPRISING: The Narrinyeri, by G. Taplin; The Adelaide Tribe, by Dr. Wyatt; The Encounter Bay Tribe, by A. Meyer; The Port Lincoln Tribe, by C. W. Schürmann; The Dieyerie Tribe, by S. Gason; Vocabulary of Woolner District Dialect (Northern Territory), by J. W. O. Bennett.	0	18	0	
1346	NEW DISCOVERIES. New Discoveries concerning the World and its Inhabitants comprehending all the Discoveries made in the several Voyages of Byron, Wallis, Carteret, and Cook together with those of Bougainville also the Voyage of Constantine John Phipps. 8vo., with 2 maps and 3 plates; half calf 1778	0	10	0	
1347	NEW SOUTH WALES. Historical Records of New South Wales. Vols. I, III and IV in 4 vols., 8vo., hf. bd. Sydney, 1892-96	2	10 2	0	
1348			12		
1349	NEW SOUTH WALES CALENDAR. For the year 1833. Post 8vo., with map, 2 plates (1 coloured) of the Code of Signals, 3 plates, and				
1350	the same. For the year 1836. Svo., with map, and 4 plates of		10		
1351	the Code of Signals; cloth, uncut ib., 1836 NEWTON (H.). In Far New Guinea: a stirring Record of Work and Observation amongst the People of New Guinea, with a Description of their Mannary Costories and Policians. See with a manual 47	1	1	0	
	of their Manners, Customs and Religions. 8vo., with map and 47				



	£	8.	d.
1352 NEW ZEALAND. A Collection of 30 Blue Books relating to th Affairs of New Zealand. Folio, sewed; VERY SCARCE 1840-59 INCLUDING: Report from the Select Committee, 3 Aug., 1840; the same, 2 July, 1844; Copies or Extracts of Despatches from the Governor, 22 April, 1845 the same, 12 June, 1845; the same, 8 April, 1846; Correspondence with L Governor Grey, 1845-6; Copies or Extracts of Correspondence between Lord Stanle and Governor Fitz-Roy, and Lt. Governor Grey, 21 May 1846; Correspondence with Governor Grey, 26 Aug., 1846; the same, June, 1847; etc. etc.	2 10 9 ; t. y	10	0
1353 NEW ZEALANDERS (The). The Library of Entertaining Knowledge. 12mo with map and 46 illustrations; half calf 183		4	6
1354 OXLEY (John). Journals of two Expeditions into the interior of New South Wales 1817-18. 2 parts in 1 vol., 4to., with 3 charts, and 5 plates, two of the plates COLOURED, a thermometrical chart, and a statist tical table of population, agriculture, etc., in New South Wales and Tasmania; half calf The expedition was for the purpose of ascertaining the course of the Lachlan River.	d - d 0 2	10	0
1355 PARKINSON (Sydney). A Journal of a Voyage to the South Seas in H.M.S. the Endeavour. Impl. 4to., LARGE PAPER, with a portrait map, and 26 plates; calf 177		2	0
1356 — another edition. With an Appendix containing an Account of the voyages of Commodore Byron, Captains Wallis, Carteret, Cook and Clerke, and M. Bougainville. Impl. 4to., LARGE PAPER; hal russia 178	, f	0	0
1357 PÉRON (F.) et L. FREYCINET. Voyage de Découvertes aux Terre Australes pendant les Années 1800, 1801, 1802, 1803 et 1804	s 4		

rédicé non M F Péron [Partio Historiano] 2 vols nov Ato

realge par m. r. rerou [rarme mistorique]. 2 vois. roy. 40.,
with portrait of Péron, 1807-16-Voyage de Découvertes aux Terres
Australes Partie Historique rédigée par M. F. Péron. Atlas par
Mm. Lesueur et Petit. 2 parts in 1 vol., impl. 4to. (the second part
edited by L. Freycinet); with 54 plates, some folding, of Maps, Plans,
Views, Objects of Natural History, etc., n. d. and 1811
그는 것 같아요. 이렇게 많은 것 같아요. 이렇게 잘 하는 것 같아요. 이렇게 잘 가지 않는 것 같아요. 이렇게 잘 하는 것 같아요. 이것 같은 것 같아요. 그는 것이 같아요. 한 것 같아요. 한 것

2 vols., roy. 4to., and 1 vol., impl. 4to., uniformly half bound in red morocco Paris, 1807-16 3 10 0

1358 — the same. 2 vols., roy. 4to., and 1 vol., impl. 4to., 23 of the plates in the Atlas being COLOURED; hf. bd. 1807-16

1360 PHILIP (A.). The Voyage of Governor Philip to Botany Bay; with an Account of the Establishment of the Colonies of Port Jackson and Norfolk Island. 4to., with 55 maps and plates; calf, rebacked 1789

1361 — the same. 4to., a fine tall copy in russia, gilt top, uncut 1789 1 17 6

4 10 0

1

0 12 6

1 12 0

1

0

- 1362 Voyage du Gouverneur Phillip à Botany Bay; avec une description de l'établissement des Colonies du Port Jackson et de l'île Norfolk. Traduit de l'Anglois. 8vo., old calf Paris, 1791
- 1363 POLACK (J. S.). New Zealand: being a Narrative of Travels and Adventures during a residence in that country between 1831 and 1837. 2 vols., 8vo., with map and 6 plates; bound 1838

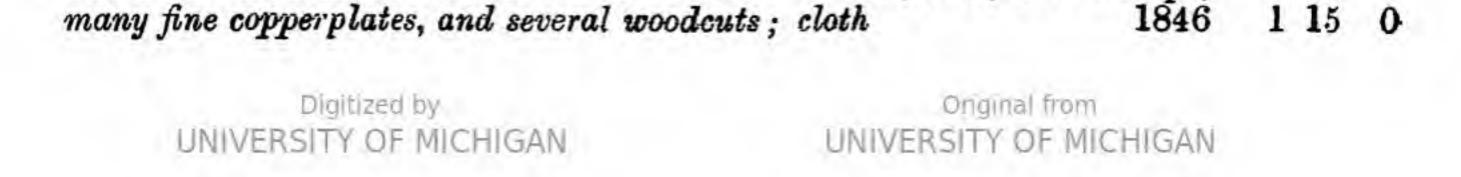
1364 PRINCE OF WALES'S ISLAND. A short Account of the Prince of Wales's Island, or Pulo Peenang, in the East Indies; given to Capt. Light, by the King of Quedah. Post 8vo., with a View of the North Point, taken by Elisha Trapaud, and a folding map of the Atlantic and Indian Oceans



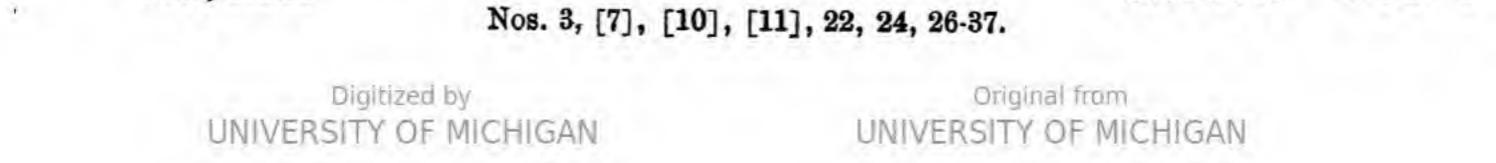
Vol. II of the text was compiled partly by F. Péron and continued by Louis Freycinet.

		£	8.	A
1365	PROESCHEL (F.). Atlas containing a Map of Australasia Sm. folio, 6 large coloured maps of which four are very large and mounted on linen; accompanied by tables, and a text relating to the chronology of discoveries and the trade and products of Australia; cloth	~	••	u.
	QUIROS (P. F. de). Voyages.—see HAKLUYT SOCIETY. II, 14-15.	1	0	0
1366	REID (T.). Two Voyages to New South Wales and Van Diemen's Land. 8vo., half calf 1822	0	12	6
1307	Ross (Sir J. C.). A Voyage of Discovery and Research in the Southern and Antarctic Regions, 1839-43. 2 vols., 8vo., with 8 maps, 8 plates, and other illustrations; cloth 1847	0	18	0
1368	RUSDEN (G. W.). HISTORY. OF NEW ZEALAND. 3 vols., 8vo., with map; cloth 1883 (1889)		18	
1369	The standard history of New Zealand. SAUNDERS (Trelawny). The Asiatic Mediterranean, and its Australian port: the settlement of Port Flinders and the province of Albert, in the Gulf of Carpentaria, practically proposed. 8vo., 120 pp., with 2 maps and 3 plates; cloth Preliminary edition, for official and private information only.	0	12	6
1370	SCHOLEFIELD (Guy H.). New Zealand in Evolution. Industrial, Econo- mic, and Political. With an Introduction by the Hon. W. Pember Reeves. 8vo., pp. xxiv and 363, with map and 49 photographic plates; cloth	0	5	0
1371	SEMON (R.). In the Australian Bush and on the Coast of the Coral Sea. Roy. 8vo., with 4 maps and 81 illustrations; cloth (pub. £1. 1s net) 1899	0	7	6
1372	Presentation copy from the author. SEPP (J. C.). Surinaamsche Vlinders. Papillons de Surinam, 3 vols. roy. 4to., with frontispiece and 152 coloured plates, the text in Dutch and French; half red morocco, gilt tops, uncut, fine copy; VERY RARE Amsterdam, 1848-52	21		
1373	SHILLIBEER (J.). A Narrative of the Briton's Voyage to Pitcairn's Island. 8vo., with 18 etchings by the author; calf gilt, gilt edges, by Rivière (the binding slightly ink-stained) 1817	1	10	0
1374	SIDNEY (S.). The Three Colonies of Australia their Pastures, Copper Mines and Gold Fields. 8vo., with plates; calf gilt 1852	0	6	0
1375	SMYTH (R. B.). The Gold Fields and Mineral Districts of Victoria Impl. 8vo., with a map and numerous illustrations, mostly of a geological character; cloth Melbourne, 1869	0	6	0
1376	SOUTH AUSTRALIA. The New British Province of South Australia. Second Edition. Post 8vo., with 4 maps and 2 plates; cloth 1835		4	
1377	SPENCER (Baldwin). Native Tribes of the Northern Territory of Australia. 8vo., pp. xx and 516, with map, 36 plates and 92 illustra- tions; cloth 1914	1	1	0
1378	STANFORD. Compendium of Geography. Australasia. Vol. I. Australia and New Zealand. By J. W. Gregory. Vol. II. Malaysia and the Pacific Archipelagoes. By F. H. H. Guillemard. 2 vols., post 8vo., with a great number of maps and illustrations; cloth 1907-08	0	12	6
1379	STEPHENS (John). The History of the Rise and Progress of the New British Province of South Australia . embracing also a full Account of the South Australian Company. Second edition. 8vo., with map, plan, table of shipping, and 4 plates; cloth 1839		12	6
1380	STOKES (J. Lort). Discoveries in Australia; with an account of the coasts and rivers explored and surveyed during the Voyage of H.M.S. Beagle, in the years 1837-43. Also a Narrative of Capt. Owen Stanley's visits to the islands in the Arafura Sea. 2 vols., 8vo., with 7 maps.			

Presentation	copy	from	the	author.	
--------------	------	------	-----	---------	--



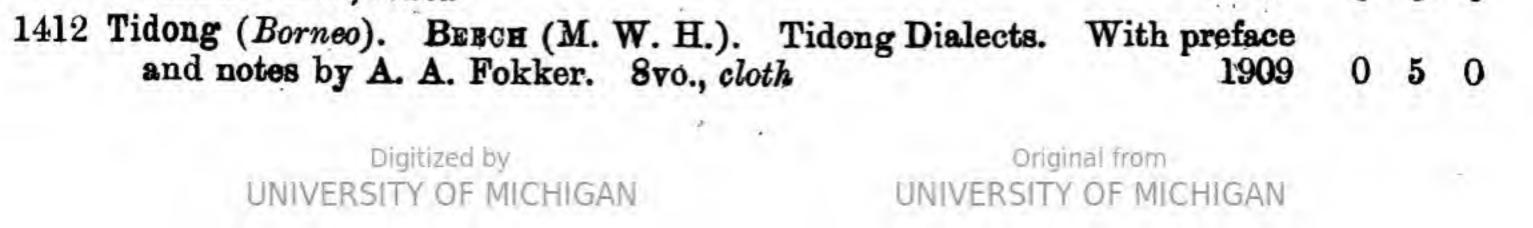
	1901	Smowny (H B) A Residence in Termonic with a description town	£	8.	d
	1991	STONEY (H. B.). A Residence in Tasmania, with a descriptive tour through the island. 8vo., green calf gilt 1856	0	7	6
	1382	STURT (Charles). Two Expeditions into the interior of Southern Australia, 1828-31, with observations on the soil, climate, and general resources of New South Wales. Second Edition. 2 vols., 8vo., with maps and plates, those of birds coloured; cloth, uncut 1834	1	5	0
	1383	[SWAINSON (Wm.)]. Auckland, the Capital of New Zealand, and the Country adjacent; including some account of the Gold Discovery in New Zealand. 8vo., with map and folding lithographic view of Auckland; cloth 1853	1	0	0
	1383	* New Zealand and its Colonization. 8vo., with a map; cloth 1859	0	7	6
		SYDNEY. Landscape Scenery illustrating Sydney, Parramatta, Richmond, Maitland, Windsor, and Port Jackson, New South Wales. Oblong 4to., title and 39 plates; cloth Sydney, 1855	1	10	0
	1385	SYDNEY GAZETTE, AND NEW SOUTH WALES ADVERTISER. No. 814. Folio, 4 pp.; unbound Sydney, G. Howe, June 26, 1819	0	10	6
	1386	—— No. 815. Folio, 4 pp.; unbound Sydney, G. Howe, July 3, 1819 TAHITI. The Quest and Occupation of Tahiti.—see HAKLUYT SOCIETY. II, 32.		10	
	1387	TASMANIA. Van Diemen's Land Annual, for 1836. Sm. Svo., cloth Hobart, 1836 Bound up with it is: "The History of the Island of Van Diemen's Land, from the year 1824 to 1835 to which is added, A Few Words on Prison Discipline."	0	15	0
	1388		0	10	0
	1389	TENCH (Capt. Watkin). Narrative of the Expedition to Botany Bay; with an Account of New South Wales To which is subjoined a list of the Civil and Military Establishments at Port Jackson. 8vo.,			•
	1000	half calf 1789	1.121	18	0
	1390		1	10	0
	1391	Тномая (Northcote W.). Kinship Organisations and Group Marriage in Australia. 8vo., with folding tables; cloth (pub. 6s net)	0	0	0
	1392		0	1	0
	1393	TUCKEY (J. H.). An Account of a Voyage to establish a colony at Port Philip in Bass's Strait on the south coast of New South Wales in H.M.S. Calcutta, 1802-3-4. 8vo., bds., uncut 1805	0	12	
-	1394		0	15	0
	1395	UNITED STATES EXPLORING EXPEDITION during the years 1838-1842. Under the command of Charles Wilkes, U.S.N. Ethnology and Philology. By Horatio Hale, Philologist of the Expedition. Impl. 4to., xi and 666 pp., with 2 charts and a map; half morocco Philadelphia, 1846 In the first part of this volume all the races of Polynesia, Melanesia, Micronesia,	8	8	0
	1396	Australia, and north-west America are described; in the second part the languages of all these races are examined and vocabularies given of most of them. VAN GENNEP (A.). Mythes et Légendes d'Australie. Etudes d'étho-		~	•
	1397	graphie et de sociologie. 8vo., sewed VICTORIA. Acclimatization Society of Victoria. 18 various reports.	0		0
		8vo., sewed 1864-1901	0	12	6



	1398	WALLACE (A. R.). The Malay Archipelago: The Land of the Orang- Utan and the Bird of Paradise. 2 vols., cr. 8vo., FIRST EDITION, with		8,		
1	1399	many illustrations; cloth; scarce 1869 WALLIS (James). Historical Account of the Colony of New South Wales and its dependent Settlements; in illustration of Twelve Views, engraved by W. Preston, a convict; from Drawings by Captain Wallis. To which is subjoined a Map of Port Macquarie by J. Oxley. Roy. folio, with map, 6 large folding plates, and 6 full-page plates; hf. bd. Ackermann, 1821			0	
		"In the whole colony it was found impossible to procure a single plate of copper fit for engraving upon; and he (the engraver) was, in consequence, forced to content himself with the common sheet copper which is employed for coppering the bottoms of ships."—Extract from Preface.	9	0	0	
	1400	WAWN (W. T.). The South Sea Islanders, and the Queensland Labour Trade, a record of Voyages 1875-91. Roy. 8vo., with 62 illus- trations, and map; cloth 1893	0	6	0	
	1401	WEBBER (James). Views in the South Seas, from Drawings in the possession of the Board of Admiralty. Impl. iolio, 16 plates, COLOURED BY HAND, with descriptive text; half morocco 1808	4	14	6	
	1402	WENTWORTH (W. C.). A Statistical Account of the British Settlements in Australasia. Third edition. 2 vols., 8vo., with 2 maps, and a view of Sydney; bds., uncut	0	12	0	
	1403	WHITE (John). Journal of a Voyage to New South Wales 4to., with 65 COLOURED PLATES representing chosen examples of the Flora and Fauna of the country; half calf 1790 The dedication is dated from Sydney Cove, Port Jackson, 1788. The illustra- tions were considered at the time to represent nondescripts, but the editor obtained the assistance of John Hunter, Dr. Smith, and Dr. Shaw for the scientific descrip-	2		0	
	1404	tions given here. WHITE (John). Illustrations prepared for White's Ancient History of the Maori. 8vo., 124 plates; sewed Wellington, 1891	0	3	6	
	1405	WILLIAMS (John). A Narrative of Missionary Enterprises in the South Sea Islands. 8vo., with coloured frontispiece (Baxter print), map, and illustrations; hf. calf With remarks on the natural history of the islands, origin, languages, traditions, and usages of the inhabitants.	Ģ	6	0	
	1406	WILSON (Captain Henry). An Account of the Pelew Islands situated in the Western Pacific composed from the journals by George Keate. Roy. 4to., with portrait, map and plates ; calf gilt 1788	0	6	0	
	1407	WOODS (J. E. T.). A History of the Discovery and Exploration of Australia. 2 vols., 8vo., with folding map in pocket, frontispiece and chart; cloth 1865	1		0	
	÷	Australasian Languages	* 	*		
-	1408	MACDONALD (D.). The Asiatic Origin of the Oceanic Languages : etymo- logical dictionary of the language of Efate (New Hebrides). Post 8vo., xx and 211 pp.; cloth	0	2	6	
	1409	TEICHELMANN (C. G.) and C. W. SCHÜRMANN. Outlines of a Grammar, Vocabulary and Phraseology of the Aboriginal Language of South Australia, spoken by the natives in and for some distance around				
1	1410	Adelaide. 8vo., sd. WILLIAMS (W.). A Dictionary of the New Zealand Language, and a concise Grammar. Second edition. 8vo., cloth 1852	0	10	6	
*	1411	Lifou (Loyalty). COLOMB (A.). Notes grammaticales sur la langue de Lifou. 8vo. seved	0	3	6	

155

۰.



£ s. d.

Addenda

- 1413 BRISBANE (Sir Thos. McDongall), Soldier, Astronomer, and 6th Governor of New South Wales, from 1821 to 1825; Brisbane, the capital of Queensland, was named after him. A. L. s., 1½ pp., 4to., from Brisbane, Greenock, 21 Nov., 1810, ordering astronomical and scientific books; also L. signed 5th Nov., 1844, explaining his reasons for waiving his "claim to the bursary, until the year 1848," &c. He established at Paramatta an observatory, and published his "Brisbane Catalogue of Stars," and many other scientific works; in N.S. Wales he improved the condition of the convicts, substituting useful labour for the treadmill; President of the Royal Society, Edinburgh, on the death of Sir Walter Scott.
- 1414 COOK (Captain). A. L. s., 1 p., 4to., to Mr. Joseph Cockfield, offering to obtain permission for him to see the specimens of rare plants collected by Mr. (afterwards Sir Joseph) Banks and Dr. Solander during Cook's first voyage. Next door to Curtiss's Wine Vaults, Mile end, 10 Decr., 1771.

Also a letter from Dr. Hawkes to Mr. Cockfield with reference to the publication of Telemachus, published in April, 1768

"Mr. Colier . . . acquented me some time ago with your desire of seeing some of Mr. Banks's rare Plants &c^a.—If you will please to let me know on what morng you can go to Mr. Banks's and I will engage that gentleman or Dr. Solander to be at home."

1415 — Leaf from the Log Book of his second voyage, being the account of the experiences on March 26, 27, 28 & 29, 1773, when off the coast of New Zealand at the entrance to Dusky Bay. A very interesting 0 0

5

58 0

72 0 0

0

fragment in the handwriting of Cook. In the entry for the 29th is an account of a trip up the bay, and of the leaving some medals and beads in the canoe of some natives who had retired to the woods on the approach of strangers March 26-29, 1773

1416 — Leaf from the Log Book, in the handwriting of Capt. Cook. The front page is headed, in a different hand, "Weather and Remarkable Occurrences from New Zealand towards Cape Horn," and covers the time between November 12-21, 1774; the second page contains marine observations from November 22 to Dec. 4.

> On Nov. 13th is the remark "An extraordinary fish of the Whale kind was seen, some called it a Sea Monster. I saw it not."

> > Nov.-Dec., 1774 56 0 0

1417 — Autograph Observations of a transit of Venus, taken on the forenoon of June 3rd. The earliest time noted is 10h. 16^m 11^s and the latest apparently 34 minutes after noon. 1 page, folio. This page was presented by Captain Cook's widow to the grandfather of Sir Joseph Dimsdale in 1823

1418 — 1 page 4to., taken from his Journal, consisting of 18 lines in autograph, on his second Voyage of Discovery, written on the Island of Tongataboo, one of the Friendly Islands. With portrait after Dance, engraved by Scriven

> "The Building called Afiatonca . . . joining my opinion with that of others inclined me to think that they are appropriated to both Temples and Buryingplaces, etc."

> This came from Wm. Upcott's collection, who wrote and signed the following in pencil, now rather faint:

"A page of his voyage; written by the celebrated Captain Cook, and was in the possession of his widow, Wm. Upcott."

1419 WATERHOUSE (G. A.) and GEORGE LYELL. The Butterflies of Australia. A Monograph of the Australian Rhopalocera. Introducing a complete scheme of Structural Classification, and giving Descriptions and Illustrations of all the Butterflies found in Australia, including a number now recorded for the first time. 4to., pp. vi and 261, with 4

40 0 0

0

0

	coloured and 38 other plates and a mo	ip; cloth	· Sydney, 1914	2	2	0	
Digitized by Original from							
	UNIVERSITY OF MICHIGAN	UNIV	ERSITY OF MICHIGAN				

A List of Selected New and Recent Publications

Ægean Archæology: an Introduction to the Archæology	t	8.	a.
of Prehistoric Greece. By H. R. HALL. 8vo., pp. xxi and 270, with a map, 1 plate in colour and 33 other plates and 112 illustrations	•	10	0
in the text; cloth 1914	0	12	6
Eroplane (The). By CLAUDE GRAHAME-WHITE and H. HARPER. 8vo., pp. 280; cloth 1914	0	3	6
Africa. Shots and Snapshots in British East Africa. By E. BENNET. 8vo., pp. xii and 312, with 2 maps and 51 illustrations; cloth 1914	0	12	6
Antarctic Adventure: Scott's Northern Party. By RAYMOND	U	14	0
E. PRIESTLEY. 8vo., pp. 376, with a map and over 150 illustrations; cloth 1914	0	15	0
—— British Antarctic Expedition 1907-9. Under the Command of Sir E. H. SHACKLETON, C.V.O. Geology. Vol. I. Glaciology, Physiography, Stratigraphy, and Tectonic Geology of South Victoria Land. By Prof. T. W. EDGEWORTH DAVID and RAY- MOND E. PRIESTLEY. With short Notes on Palæontology by T. G. Taylor and Prof. E. J. Goddard. 4to., pp. xxiv and 319, with 95 plates and 67 illustrations in the text; boards 1914	3	3	0
—— British Antarctic ("Terra Nova") Expedition, 1910. Natural History Report. GEOLOGY Vol. I, No. 1, pp. 1-49. Antarctic Fossil Plants. By A. C. SEWARD. 4to., with 8 plates, a map and 6 text illustrations; sewed British Museum, 1914	0	6	0
Assam. History of Upper Assam, Upper Burmah, and North Eastern Frontier. By COLONEL Z. W. SHAKESPEAR. 8vo., pp. xx and 256, with 3 maps and 68 illustrations, including 2	•	10	0
coloured plates; cloth Babylon. The Excavations at Babylon. By ROBERT KOLDEWEY.	0	10	0
Translated by Agnes S. Johns. 8vo., pp. xix and 335, with 255 illus-			
trations and plans; cloth The excavations were carried out between the years 1899 and 1912,	1	1	0
Biblical Libraries: a Sketch of Library History from 400 B.C. to A.D. 150. By ERNEST CUSHING RICHARDSON. Post 8vo., pp. xvi and 252, with 30 illustrations; cloth Princeton, 1914	0	F	e
pp. xvi and 252, with 30 illustrations; cloth Princeton, 1914 Blaeu. Willem Janszoon Blaeu, 1571-1638: A Sketch of his Life and Work, with an especial reference to his Large World Map of 1605. By EDWARD LUTHER STEVENSON. 8vo., pp. 67, with plates, and a facsimile of the unique copy of the map in a large portfolio	U	5	U
The Hispanic Society of America, New York, 1914 Willem Jansz. Blaeu, one of Holland's most eminent seventeenth century citizens, achieved great distinction as mathematician and astronomer, as engraver and printer-publisher of maps and navigators' charts, as globemaker and maker of mathematical instruments. His own maps, and those issued from his famous printing house under the direction of his son and successor, John Blaeu, notably the World Map of 1605, and the great Atlas in 12 volumes, are among the most im- portant appearing in that day when Holland was leading the world in the art of engraving, and particularly in that of map-making. Among the treasures of the Hispanic Society of America may be found a unique copy of the World Map in two large hemispheres, issued in 1605. A facsimile edition of this map in eighteen sheets, corresponding to the eighteen sheets of the original, has been issued, printed on a fine quality of Van Gelder hand-made paper, to which is added a brief descrip- tive text, preceded by a sketch of the life and work of Blaeu.	2	10	0

Bolton (Joseph Shaw). The Brain in Health and Disease.



158 BERNARD QUARITCH'S CATALOGUE OF GEOGRAPHY AND TRAVELS

Borrow (George). Welsh Poems and Ballads. With an Introduction by Ernest Rhys. 8vo., cloth 1914

the same. Svo., printed on HAND-MADE PAPER; cloth 1914 Besides the Odes and other Poems from the Welsh that George Borrow first gave to us in "Wild Wales," "Targum," and other works, several others from the same stock were left among his remains, some of which have never yet been published. Mr. Gurney and Mr. Thomas J. Wise, who have acquired the copyright in the remaining manuscript pieces and fragments, have given permission to print them in a limited edition. Only 350 copies have been printed, fifty of which are on handmade paper.

Budge (E. W.). The Book of the Dead. The Papyrus of Ani. A reproduction in facsimile. Edited, with hieroglyphic Transcript, Translation and Introduction, by E. A. WALLIS BUDGE. 2 vols., roy. 8vo., with coloured reproduction of the papyrus in 37 plates; cloth 1913

The importance of this famous Papyrus can hardly be over-estimated. It was acquired by the British Museum in 1888 and is the largest, most perfect and best illuminated of all the Papyri of the Theban recension of the Book of the Dead. Two facsimiles of the text and a volume of translation have been published by the British Museum, but the two facsimiles are quite out of print. The trustees of this institution have therefore sanctioned the issue of the present edition in which supplementary chapters and sections have been added from the funerary papyri which have been acquired by the British Museum since the publication of their second edition in 1892. The translations have been rewritten and the notes have been corrected and amplified in the light of recent discoveries. The greater part of the introduction has also been rewritten, the whole being thus fully revised to date.

Burlington Fine Arts Club Publication. Exhibition of Early English Earthenware. 4to., pp. xlviii and 150, with 50 plates illustrating 135 objects; buckram Privately printed, 1914

Canada. The Fall of Canada. A Chapter in the History of the

2 0

3

0

3

2

đ.

0

0

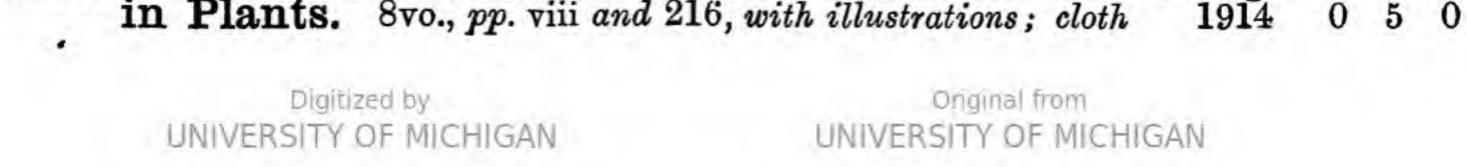
£

8.

0 15

1 1

Seven Years War. By GEORGE M. WRONG. 8vo., pp. 272, with 7 maps and 5 plates; cloth 1914	0	8	6
Cartwright (Julia). Italian Gardens of the Renaissance. 8vo., with 16 illustrations; cloth 1914	0	10	6
Cathedrals and Cloisters of Northern France. By ELISE WHITLOCK ROSE. 2 vols., 8vo., pp. xvii, 297, x and 345, with numerous plates and other illustrations; cloth 1914	1	1	0
Chatterton (E. Keble). The Old East Indiamen. 8vo., pp. viii and 343, with 1 coloured and 32 other plates; cloth 1914	Ĝ	12	
Cochrane. The Guilt of Lord Cochrane in 1814: A Criticism. By Lord EllENBOROUGH. 8vo., cloth 1914	0	12	6
Cook (T. A.). The Curves of Life. 8vo., pp. xxx and 470, with 76 plates; cloth A further study by the author of "Spirals in Nature and Art."	0	12	6
Cox (J. Charles). The English Parish Church: an Account of the chief building types and of their materials during nine Centuries. Post 8vo., pp. xiii and 338, with numerous illustrations; cloth 1914	0	7	6
Della Robbia (Luca). By ALLAN MARQUAND. 4to., pp. xl and 286, with 186 illustrations; cloth The third volume of "Princeton Monographs in Art and Archaeology."	1	12	6
Denbigh. An Inventory of the Ancient Monuments in Wales and Monmouthshire. IV. County of Denbigh. Folio, pp. xx and 204, with more than 100 illustrations; sewed 1914 A new volume of the series issued by The Royal Commission on the Ancient and Historical Monuments and Constructions in Wales and Monmouthshire.	0	10	0
Discoveries and Inventions of the Twentieth Century. By E. CRESSY. 8vo., pp. 398; cloth A supplement to Routledge's "Discoveries and Inventions of the Nineteenth Century", dealing with the last 25 years.	0	7	6
Dixon (Henry H.). Transpiration and the Ascent of Sap			



RECENT PUBLICATIONS

-

159

£ s. d. Decorative Art (Batsford's Library of). 3 vols., folio, with 13 coloured plates and 807 other illustrations, many occupying the whole 5 1914 5 page; cloth 0 CONTENTS Decoration in England. From 1660 to 1770. By FRANCIS LENYGON. Pp. 300, with 4 coloured plates and 350 other illustrations 2 0 0 Furniture in England. From 1660 to 1760. By FRANCIS LENYGON. Pp. 300, with 5 coloured plates and 400 other illustrations 2 0 0 Tapestry Weaving in England. From the Earliest Times to the End of the XVIIIth Century. By W. G. THOMSON. Pp. 180, with 4 coloured plates and 57 other illustrations 1 10 0 These 3 volumes form a complete and systematic survey of English Furniture and Decoration in the XVIIth and XVIIIth Centuries. The Series is arranged on an original plan, by which the illustrations are grouped comparatively under separate subjects, and thus the course of development of each can be continuously followed in its various phases. This is specially valuable in connection with the Furniture, as in most works an arbitrary and vexatious period division usually severs the treatment of each article into disconnected compartments. The text is concise and informative and aims at supplying the historical setting and aspect. These volumes enable all who peruse them to realise,

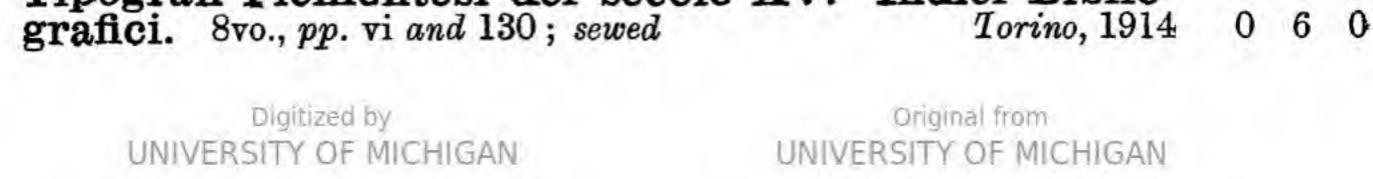
with clearness, how greatly English art is indebted to the versatility and power of XVIIIth Century craftsmanship, and the refinement lavished upon the accessories of domestic life.

Great pains have been devoted to the selection of the examples which the author is enabled to include from over one hundred of the most important Historical Mansions and Private and Public Collections throughout England.

The volumes are sold separately at the prices affixed.

Dodgson (Charles Lutwidge). Alice's Adventures in Wonderland. By LEWIS CARROLL. With the original illustrations by John Tenniel. 8vo., pp. xii and 131, handsomely printed in the

Riccardi fount; boards 15s; or, parchment 1914 An exceedingly handsome edition of this famous classic.	1	1	0
Dugmore (A. Radclyffe). The Romance of the Beaver. 8vo., pp. xvi and 225 with 92 full-page plates and several text illustrations; cloth 1914	0	6	-0
Earthenware-see under BURLINGTON FINE ARTS CLUB.			
Firenze. Il Pavimento del Battistero di Firenze esplicato ne' suoi elementi geometrici. Oblong folio, pp. viii with 29 plates ; cloth Brescia, 1914	1	0	0
Fletcher (C. R. L.). The Making of Western Europe: Being an Attempt to trace the Fortunes of the Children of the Roman Em- pire. Vol. II. The First Renaissance, 1000-1190 A.D. 8vo., pp. x and 435, with maps and genealogical tables; cloth 1914	0	7	6
Fly. The House-Fly (Musca Domestica Linn.). Its Structure, Habits, Development, Relation to Disease and Control. By C. GORDON HEWITT. 8vo., pp. xv and 382, with numerous illustrations; cloth 1914		15	
Fruit Trees. The Culture of Fruit Trees in Pots. By JOSH BRACE. Post 8vo., pp. xi and 110, with illustrations; cloth 1904	0	5	0
German Civilization. History of German Civilization: a General Survey. By ERNST RICHARD. Post 8vo., pp. x and 545; cloth 1911	0	8	6
Gray (W. Forbes). Some Old Scots Judges. Anecdotes and Impressions. 8vo., pp. xii and 317, with 12 portraits; cloth 1914	0	10	6
Hausa Superstitions and Customs: an Introduction to the Folk Lore and the Folk. By Major A. J. N. TREMEARNE. 8vo., pp. xv and 548, with map and about 250 illustrations; cloth 1913	1	1	0
Incunabula. Museo Nazionale del Libro-Torino. Dott. Prof. Francesco Consentini. Gli Incunaboli ed. i Tipografi Piemontesi del secolo XV. Indici Biblio-			



160 BERNARD QUARITCH'S CATALOGUE OF GEOGRAPHY AND TRAVELS

- M. And Thermalian Thermalian of Tables	£	8.	d.
Indian Art. Visvakarma: Examples of Indian Architecture, Sculpture, Painting, Handicraft. Chosen by Dr. ANANDA K. COOMARASWAMY. Part viii, pp. 30, with 20			
collotype plates ; sewed The above part concludes the first series of this admirable periodical.	0	4	6
Jewellery. Chats on Old Jewellery and Trinkets. By MACIVER PERCIVAL. Post 8vo., pp. 384, with 38 plates and other illustrations; cloth 1912	0	5	0
Jungle Sport in Ceylon: From Elephant to Snipe. By MARCUS W. MILLETT. 8vo., pp. xvi and 268, with 80 illustrations; cloth 1914			6
Lubbock. Life of Sir John Lubbock: Lord Avebury. By HORACE G. HUTCHINSON. 2 vols., 8vo., pp. xiv and 388, x and 334,			
with 4 plates; cloth Macnaghten (Sir Melville L.) Days of my Years. 8vo.,		10	
pp. 300, cloth Miscellany of a Japanese Priest. Being a translation of Tsure-zure	0	12	6
Gusa. By WILLIAM N. PORTER. With an Introduction by Sanki Ichikawa. 12mo., pp. 216, with 7 illustrations; cloth 1914 Nansen (Fridthof). Through Siberia: the Land of the	0	2	6
Future. Translated by Arthur G. Chater. Roy. 8vo., pp. xvi and 478, with 3 maps and a large number of illustrations; cloth 1914	0	15	0
Napoleon's Russian Campaign of 1812. By EDWARD FOORD. 8vo., cloth 1914	0	16	0
Napoleon (Life of). By Major ARTHUR GRIFFITHS. Post 8vo., pp. xvi and 434; with numerous illustrations, 2 of which are in colour; cloth 1914	0	6	0
Old Interiors in Belgium. By Professor K. SLUYTERMAN. Folio, with			
100 collotype plates, in a portfolio Prof. Sluyterman's previous work "Old Interiors in Holland" can still be supplied, price £5. net.	9	0	0
Poland. Sketches in Poland. Written and Painted by FRANCES DELANOY LITTLE. 8vo., pp. vii and 344, with a map, 12 plates in colour and 2 other plates; cloth 1914	0	9	0
Price (M. P.). The Diplomatic History of the War. 8vo., cloth 1914	0	7	6
This volume is the first complete record of the events preceding the war. Rhys (Sir John). Gleanings in the Italian Field of Celtic Epigraphy. Roy. 8vo., pp. 55, with 6 plates; sewed			
The British Academy, 1914 Roosevelt (Theodore). Through the Brazilian Wilderness.	0	5	0
Svo., pp. xvi and 374, with 2 maps and 49 illustrations; cloth 1914 Rose (J. Holland). The Origins of the War. Lectures	0	18	0
delivered in the Michaelmas Term, 1914. Post 8vo., pp. vi and 201; cloth 1914	0	2	6
Stanford (Sir Charles Villiers). Pages from an Unwritten Diary. 8vo., pp. 328; cloth 1914			
Synge (John M.). Dramatic Works. Post 8vo., pp. 377, with a portrait; cloth 1914		6	
The only complete edition in one volume.	v	U	U
Treitschke: his Life and Works. Translated into English for the first time. 8vo., pp. 329, with a portrait; cloth 1914	0	7	6
	0	6	0
Villon (François). Poems. Translated by H. DE VERE STACPOOLE. 8vo., ÉDITION DE LUXE, pp. xii and 299, with frontispiece; parch- ment 1913	1	1	0
Women of the Classics. By MARY STURGEON. 8vo., pp. 292, with 16			



By A. E. NORDENSKIÖLD

1

FACSIMILE ATLAS TO THE EARLY HISTORY OF CARTOGRAPHY

WITH REPRODUCTIONS OF THE

MOST IMPORTANT MAPS PRINTED IN THE FIFTEENTH AND SIXTEENTH CENTURIES

With English Text rendered from the Swedish by

EKELÖF AND CLEMENTS R. MARKHAM

Roy. folio, with 51 large maps printed as plates, and 84 of somewhat smaller size printed in the letterpress, reproducing the rarest and most important maps which were printed in the fifteenth and sixteenth centuries; half morocco Stockholm, 1889

Price £5. 5s. net

An admirably scientific work, which may be regarded as almost exhaustive of the subject. Jomard and Santarem might be said to have produced an imperfect first volume of an Illustrated History of Cartography treating irregularly upon the manuscript sources; Nordenskiöld's atlas might be called the complete second volume dealing with the entire printed or engraved material. It is indispensable as furnishing by far the best apparatus for studying the growth of geographical science, and the gradual enlargement of knowledge with regard to the surface of the globe.

PERIPLUS

AN ESSAY ON

THE EARLY HISTORY OF CHARTS AND SAILING-DIRECTIONS

TRANSLATED FROM THE SWEDISH ORIGINAL BY FRANCIS A. BATHER

With numerous Reproductions of Old Charts and Maps

Roy. folio, pp. x, 208, with 60 large maps apart from the text, and 100 maps of smaller size printed in the text; half morocco

Stockholm, 1897

Price £5. 5s. net

This second volume deals with the earlier and mainly unprinted portion of the subject of Cartography, and gives for the first time in literature a comprehensive view of the early MS. maps and Portulani, carried through the Middle Ages and ending, as a rule, with the sixteenth century.

- oronnani, ourrou unouon uno mono moro moro	11
Digitized by	Original from
UNIVERSITY OF MICHIGAN	UNIVERSITY OF MICHIGAN

Just Published:

ITALIAN BOOK-ILLUSTRATIONS AND EARLY PRINTING

A Catalogue of Early Italian Books in the Library of C. W. DYSON PERRINS

Printed at the University Press, Oxford and published by Bernard Quaritch

1914

4to., pp. xiii and 255. with 6 plates in collotype and 110 other reproductions in facsimile; cloth 1914

Price £2. 2s. net

Only 125 copies have been printed, of which 90 are for sale.

This Catalogue of a rich collection of Italian illustrated books has been made by Mr. Alfred W. Pollard, whose name is a guarantee for the full and scholarly descriptions which it contains. Three hundred and twenty-eight books, nearly half of which were printed in the fifteenth century, are here catalogued in detail, with full collations and notes on the illustrations.

As MR. POLLARD remarks: "Taking the catalogue as it stands it will be found that it illustrates very fully the course of book-illustration in Italy."

HERALDRY IN SCOTLAND

INCLUDING A RECENSION OF "THE LAW AND PRACTICE OF HERALDRY IN SCOTLAND" BY THE LATE GEORGE SETON, ADVOCATE

BY

J. H. STEVENSON

2 vols., cr. 4to., with upwards of 300 illustrations, many of which are coloured; cloth 1914

Price £4. 4s. net

For this work more than 230 new illustrations have been specially prepared, a large number of them being IN COLOUR. These consist of reproductions of Armorials, of old Coats of Arms, of Seals, Brasses, Insignia, and other illustrations of Heraldic The greatest care has been taken to make these new illustrations interest. interesting as works of art and accurate from the Heraldic point of view.

In addition to these illustrations, more than eighty of the beautiful woodcuts which appeared in Mr. Seton's volume have been used, making the total number of illustrations considerably in excess of 300.

'Heraldry in Scotland' was at one time planned as a new edition, completely revised and greatly extended, of the well-known and authoritative work, The Law and Practice of Heraldry in Scotland nublished by the late Mr. George Seton

in 1863.	ind, published by the late Mr. George Secon
Digitized by	Original from
UNIVERSITY OF MICHIGAN	UNIVERSITY OF MICHIGAN

Just Published:

A MOST IMPORTANT CONTRIBUTION TO THE HISTORY OF RELIGIONS

A STUDY IN ANCIENT RELIGION

. **

By ARTHUR BERNARD COOK

FELLOW AND LECTURER OF QUEEN'S COLLEGE, CAMBRIDGE

VOLUME I

ZEUS GOD OF THE BRIGHT SKY

8vo., pp. xliii and 885, with coloured frontispiece and 42 plates, and 569 illustrations in the text; cloth Cambridge, 1914

Price £2. 5s.

"The present volume is the first of two in which I have endeavoured to trace the development and influence of Zeus. It would seem that the Greeks, starting from a sense of frank childish wonder, not unmixed with fear, at the sight of the animate sky, mounted by slow degrees of enlightenment to a recognition of the physical, intellectual, and moral supremacy of the sky-god. Dion Chrysostomos in a memorable sentence declared Zeus to be 'the giver of all good things, the Father, the Saviour, the Keeper of mankind.' On the lower levels and slopes of this splendid spiritual ascent the Greeks found themselves at one with the beliefs of many surrounding peoples, so that a fusion of the Hellenic Zeus with this or that barbaric counterpart often came about. On the higher ground of philosophy and poetry they joined hands with a later age and pressed on towards our own conceptions of Deity. I have therefore felt bound to take into account not only the numerous adaptations of Levantine syncretism but also sundry points of contact between Hellenism and Christianity."—Extract from the Preface.

RITUAL OF THE MYSTERY:

OF THE

JUDGMENT OF THE SOUL FROM AN ANCIENT EGYPTIAN' PAPYRUS

TRANSLATED AND EDITED BY

M. W. BLACKDEN, S.R.I.A., VII°.,

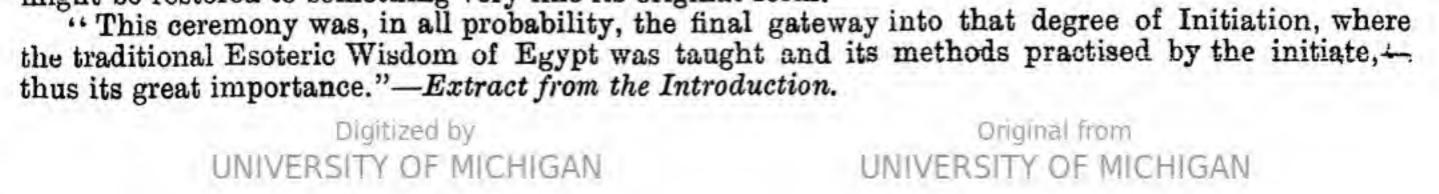
Late of the Archæological Survey, Egypt Exploration Fund.

Post 8vo., pp. 36, with coloured frontispiece, "THE PSYCHOSTASIA," from the Papyrus of Ani; cloth The Societas Rosicruciana in Anglia, (1914)

Price 5s.

"More than one writer has seen in certain portions of the Antient Egyptian 'Book of the Dead' transcriptions of fragments of Initiatory Ceremonial for the benefit of the Living, rather than Priestly practices for the benefit of the Dead.

"An almost continuous study of the book, spreading over some three or four years, has led me to conclude that such is the origin of by far the greater part of the book. I also discovered that the ritual of one particular initiatory degree was the source of so many chapters and allusions that it might be restored to something very like its original form.



L'ARMÉE DU DUCHÉ DE VARSOVIE de 1807 à 1815

Par

JAN V. CHELMINSKI

Texte par le COMMANDANT A. MALIBRAN

Folio, pp. iii and 315, with 48 plates in colour, 10 other plates and 24 illustrations in the text; sewed Paris, 1913

Price £5.

A most important contribution to the study of Napoleon's military career. The Army of Warsaw was with Napoleon in his most famous campaigns, in the Peninsula, Italy, Germany and Russia. In the latter campaign it formed the 5th corps of the Emperor's army. During the campaign in France in 1814 the Polish troops were disseminated among the French corps, and therefore, being no longer a separate army, this history does not deal in detail with this phase of its existence.

By a clause of the Treaty of Paris in 1815, permission was granted to re-form the Army of Warsaw and to keep a standing army of Poles in Poland. Following the unsuccessful insurrection against Russian rule in 1830-31 this right was rescinded, and the army was incorporated in the Russian forces.

During the whole of its career the "Armée de Varsovie" covered itself with glory, a fitting tribute to which may be extracted from the Preface: "Nous avons cherché ainsi à rendre justice à l'armée du duché de Varsovie, dont la vaillance et le dévouement ont si souvent contribué au succès des armées françaises; à ces soldats qui ont prodigué leur sang à cóté des troupes françaises, dont ils furent toujours et jusqu'à la fin les plus fidelès alliés."

The illustrations, which supplied the motif for the book, are very artistic and exact. They serve to illustrate the uniforms worn by the various regiments, the details for which were obtained by reference to a series of coloured drawings executed in 1810 by an officer in the "Armée de Varsovie," and also to the collection of military drawings conserved in the "Bibliothéque polonaise de Paris."

The general effect of the book is very artistic. Handsomely printed on fine paper the work should form a welcome addition to any military library or Napoleon collection.

The ordinary edition is limited to 700 copies, and there is also an édition de luxe



NOTICE TO. LIBRARIANS

BERNARD QUARITCH would draw attention to the fact that although he is generally known to the world as a dealer in the rarer and more expensive books which appeal to wealthy collectors, the department of Rare and Curious Books is but one of the various sections of his business, which is designed to include every branch and ramification of the Bookselling Trade.

Although his stock of the rarer books is larger and more universal than that of any other dealer, the departments of ancient and recent Scientific Books, Works on the various Arts, and the General Literature of all Nations, are thoroughly representative and comprehensive.

The Publishing Department has recently been responsible for the issue of the following books:

HOBSON, WORCESTER PORCELAIN. £6.6s. GORER, CHINESE PORCELAIN. £10.10s. MARTIN, PERSIAN MINIATURES. £20.

PERRIN, BRITISH FLOWERING PLANTS. £15. 15s. GILES, CHINESE DICTIONARY. £6. 16s. 6d.

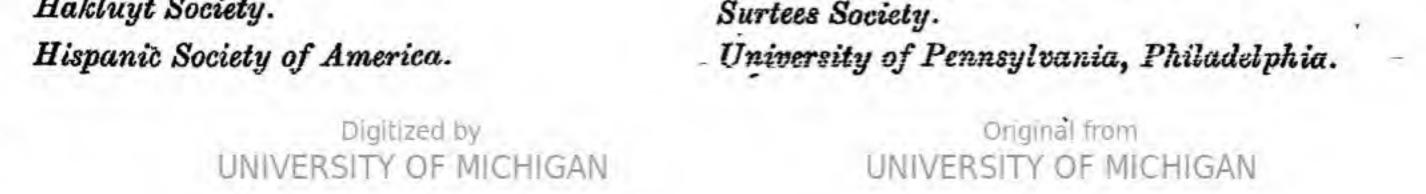
and various books by W. C. Hazlitt, H. C. Hoskier, Prof. Petrie, Prof. H. A. Giles, Prof. A. H. Gardner, J. R. McClymont, F. Parkes-Weber, and others. Bernard Quaritch is always ready to act as the publisher of scientific and learned books.

Another large department is devoted to the Sale of the Works issued by Learned Societies, as he is the Agent for the publication of the books issued by the BRITISH MUSEUM and the GOVERNMENT OF INDIA, and is the London Agent for the following Museums and Learned Societies:

Asiatic Society of Bengal. Australian Museum, Sydney. Bernice Pauahi Bishop Museum, Honolulu. Boston Museum of Fine Arts. Cairo Museum. Corporation of the City of London. Egyptian Exploration Fund. Egyptian Research Account. Field Museum of Natural History, Chicago. Gypsy Lore Society. Hakluyt Society.

Institut Français d'Archéologie Orientale, Cairo. 3

Metropolitan Museum of Art, New York. Peabody Museum of American Archæology. Plainsong and Mediæval Music Society. Royal Botanic Garden, Edinburgh. Royal Numismatic Society of London. Royal Society of Canada. Rylands Library, Manchester. Selden Society. Society of Antiquaries, London.



AGENCY FOR THE SUPPLY OF PUBLIC LIBRARIES

This Department, which is thoroughly equipped, has increased very largely during the last few years, probably owing to the fact that it is realised that Bernard Quaritch's assistants are trained booksellers, The firm is the trusted agent of various public libraries in America and the British Colonies for the supply of New and Secondhand Books, Periodicals, and Newspapers.

As it is possible that, owing to the present war, many librarians of public bodies who hitherto have been supplied by German agencies, have found their supplies cut off, Bernard Quaritch offers his services as European Agent for the supply of everything connected

with the Bookselling trade, even if it be only temporarily until the war be finished.

.

A Special Department is devoted to the search for old or rare books desired by clients. Quite recently Bernard Quaritch was able to supply to a customer a book that he had asked for when a boy at Eton forty years previously. This affords an instance of how "books wanted" are filed and continuously sought after.

Bernard Quaritch also offers his services to buy for customers at Sales by Auction. He is also always ready to give clients his advice on all matters pertaining to this or to any department of Bookselling. Catalogues are issued periodically and are sent to those interested.

BERNARD QUARITCH.

Digitized by	Original from
UNIVERSITY OF MICHIGAN	UNIVERSITY OF MICHIGAN

Digitized by	Original from	
UNIVERSITY OF MICHIGAN	UNIVERSITY OF MICHIGAN	

Digitized by	Original from
UNIVERSITY OF MICHIGAN	UNIVERSITY OF MICHIGAN

Digitized by	Original from	
UNIVERSITY OF MICHIGAN	UNIVERSITY OF MICHIGAN	

	Digitized by	Original from
	UNIVERSITY OF MICHIGAN	UNIVERSITY OF MICHIGAN

